



PROJECT LOCATION 99 AVE 120 AVE 112 PIXLEY VICINITY MAP

SPECIAL NOTE
WHERE UNDERGROUND AND SURFACE STRUCTURES ARE SHOWN ON THE PLANS, THE LOCATIONS, DEPTH AND DIMENSIONS OF STRUCTURES ARE BELIEVED TO BE REASONABLY CORRECT, BUT ARE NOT GUARANTED. SUCH STRUCTURES ARE SHOWN FOR THE INFORMATION OF THE CONTRACTOR, BUT INFORMATION SO GIVEN IS NOT TO BE CONSTRUED AS A REPRESENTATION THAT SUCH STRUCTURES WILL, IN ALL CASES, BE FOUND WHERE SHOWN, OR THAT THEY REPRESENT ALL OF THE STRUCTURES WHICH MAY BE

SITE SAFETY AND PROTECTION NOTES
THE DUTY OF THE ENGINEER, OWNER OR ITS AGENTS TO CONDUCT CONSTRUCTION REVIEW OF THE CONTRACTOR'S PERFORMANCE AND THE UNDERTAKING OF INSPECTIONS OR THE GIVING OF INSTRUCTIONS AS AUTHORIZED HEREIN IS NOT INTERDED TO INCLUDE REVIEW OF THE ADEQUACY OF THE CONTRACTOR'S SAFETY MEASURES IN, ON, OR NEAR THE CONSTRUCTION SITE AND SHALL NOT BE CONSTRUCT AS SUPERVISION OF THE ACTUAL CONSTRUCTION NOR MAKE THE ENGINEER, OWNER OR ITS AGENTS RESPONSIBLE FOR PROVIDING A SAFE PLACE FOR THE PERFORMANCE OF WORK BY THE CONTRACTOR, SUBCONTRACTORS, OR SUPPLIERS, OR FOR ACCESS, VISITS, USE,

THE CONTRACTOR SHALL HAVE AT THE WORK SITE, COPIES OR SUITABLE EXTRACTS OF CONSTRUCTION SAFETY ORDERS, ISSUED BY CAL—OSHA. CONTRACTOR SHALL COMPLY WITH PROVISIONS OF THESE AND ALL OTHER APPLICABLE LAWS, ORDINANCES AND REGULATIONS. THE CONTRACTOR MUST COMPLY WITH PROVISIONS OF THE SAFETY AND HEALTH REGULATIONS FOR CONSTRUCTION, PROMULGATED BY THE SECRETARY OF LABOR UNDER SECTION 107 OF THE CONTRACT WORK HOURS AND SAFETY STANDARDS ACT, AS SET FORTH IN TITLE 29 C.F.R.

TO PROTECT THE LIVES AND HEALTH OF CONTRACTOR'S EMPLOYEES UNDER THE CONTRACT, THE CONTRACTOR SHALL COMPLY WITH ALL PERTINENT PROVISIONS OF THE "MANUAL OF ACCIDENT PREVENTION IN CONSTRUCTION" ISSUED BY THE ASSOCIATED GENERAL CONTRACTORS OF AMERICA, INC., AND SHALL MAINTAIN AN ACCURATE RECORD OF ALL CASES OF DEATH, OCCUPATIONAL DISEASE, AND NUURY REQUIRING MEDICAL ATTENTION OR CAUSING LOSS OF TIME FROM WORK, ARISING OUT OF AND IN THE COURSE OF EMPLOYMENT

THE CONTRACTOR ALONE SHALL BE RESPONSIBLE FOR THE SAFETY, EFFICIENCY, AND ADEQUACY OF CONTRACTOR'S FACILITIES, APPLIANCES, AND METHODS AND FOR ANY DAMAGE, WHICH MAY RESULT FROM THEIR FAILURE OR THEIR IMPROPER CONSTRUCTION, MAINTENANCE OR OPERATION.

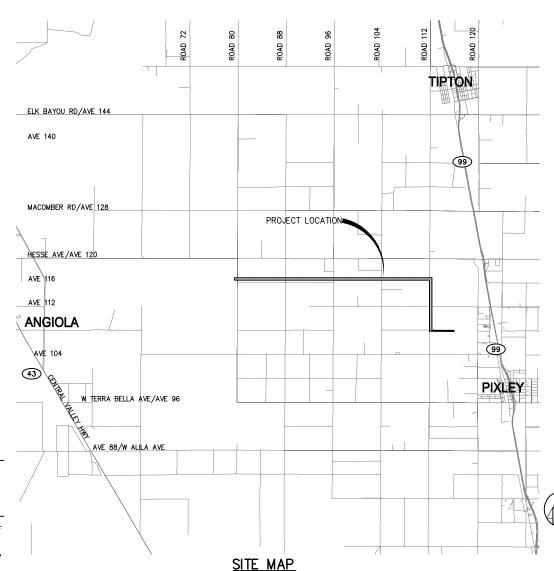
THE CONTRACTOR AGREES THAT IT SHALL ASSUME SOLE AND COMPLETE RESPONSIBILITY FOR JOB SITE CONDITIONS DURING THE COURSE OF CONSTRUCTION OF THIS PROJECT, INCLUDING SAFETY OF ALL PERSONS AND PROPERTY; THAT THIS REQUIREMENT SHALL APPLY CONTINUOUSLY AND NOT BE LIMITED TO NORMAL WORKING HOURS; AND THAT THE CONTRACTOR SHALL DEFEND, INDEMNIFY AND HOLD THE OWNER, PROVOST & PRITCHARD CONSULTING GROUP, AND THEIR RESPECTIVE AGENTS HARMLESS FROM ANY AND ALL LIABILITY, REAL OR ALLEGED, IN CONNECTION WITH THE PERFORMANCE OF WORK ON THIS PROJECT, EXCEPTING FOR LIABILITY ARISING FROM THE SOLE NEGLIGENCE OF OWNER, ENGINEER, OR THEIR RESPECTIVE AGENTS.

THE OWNER AND ITS AGENTS' SITE RESPONSIBILITIES ARE LIMITED SOLELY TO THE ACTIVITIES OF THEIR EMPLOYEES ON SITE. THESE RESPONSIBILITIES SHALL NOT BE INFERRED BY ANY PARTY TO MEAN THAT THE OWNER OR ITS AGENTS HAVE RESPONSIBILITY FOR SITE SAFETY, SAFETY IN, ON, OR ABOUT THE SITE IS THE SOLE AND EXCLUSIVE RESPONSIBILY OF THE CONTRACTOR ALONE. THE CONTRACTOR'S METHODS OF WORK PERFORMANCE, SUPERINTENDENCE AND THE CONTRACTOR'S EMPLOYEES, AND SEQUENCING OF CONSTRUCTION ARE ALSO THE SOLE AND EXCLUSIVE RESPONSIBILITIES OF THE CONTRACTOR ALONE.

PIXLEY IRRIGATION DISTRICT

TULARE COUNTY

LATERAL 4 CANAL PROJECT



TOPOGRAPHY NOTE
TOPOGRAPHY SHOWN IS FROM FIELD SURVEYS CONDUCTED FFBRUARY, 2018.

BOUNDARY NOTE

THE BOUNDARY/EASEMENT INFORMATION SHOWN ON THESE PLANS IS BASED UPON RECORD INFORMATION TIED TO PHYSICAL MONUMENTS, AND WAS PREPARED UNDER THE DIRECTION OF TIMOTHY M. ODOM, PLS 8468.

BASIS OF BEARINGS
THE CALIFORNIA COORDINATE SYSTEM OF 1983, ZONE 4, AS ESTABLISHED LOCALLY BY NETWORK RTK OBSERVATIONS.

PROJECT BENCHMARK
ALL ELEVATIONS ARE NAVD88, AS ESTABLISHED BY GPS OBSERVATIONS USING LEICA'S SMARTNET REAL TIME RTK

TBM #1
BRASS DISK IN HEADWALL OF PIXLEY IRRIGATION DISTRICT DITCH, 100' WEST OF FRIANT KERN CANAL, 120' NORTH OF HIGHWAY

ELEVATION = 405.45'

NGS STATION "QUAIL", ALUMINUM DISK IN CULVERT HEADWALL, SOUTHWEST CORNER OF AVENUE 120 AND ROAD 120. FIFVATION = 25817'

BRASS DISK IN A WELL PAD, 72' WEST OF THE HOMELAND ELEVATION = 187.43'

GENERAL NOTES

- 1. PIXLEY IRRIGATION DISTRICT (559-624-7151) SHALL BE CONTACTED AT LEAST 48 HOURS PRIOR TO COMMENCEMENT OF WORK ON OR NEAR EXISTING DISTRICT FACILITIES.
- USED MATERIAL, REJECTS, MISFITS, OR SECONDS, ETC. ARE NOT ACCEPTABLE FOR USE ON PIXLEY IRRIGATION
- ALL CONSTRUCTION SHALL BE IN CONFORMANCE WITH THESE PLANS AND PIXLEY IRRIGATION DISTRICT SPECIFICATIONS.
- CONTRACTOR SHALL FIELD VERIFY THE HORIZONTAL AND VERTICAL LOCATIONS OF ALL EXISTING FACILITIES PRIOR TO COMMENCING WORK. CALL UNDERGROUND SERVICE ALERT (USA) AT 8-1-1. CONTRACTOR SHALL MAKE ENGINEER AWARE OF ANY DISCREPANCIES.
- ALL CAST-IN-PLACE CONCRETE STRUCTURES SHALL BE FORMED INSIDE AND OUT AND CONCRETE VIBRATED SUFFICIENTLY TO PROVIDE FOR SMOOTH SURFACED WALLS/FLOORS WITHOUT VOIDS AND HONEYCOMBS.
- PIXLEY IRRIGATION DISTRICT SHALL INSPECT ALL WORK PHASES ON CONCRETE FACILITIES FOR CONFORMANCE TO SPECIFICATIONS. REINFORCING SHALL NOT BE ENCASED IN CONCRETE WITHOUT PRIOR INSPECTIONS. LIKEWISE, CONCRETE SHALL NOT BE COVERED WITH EARTH PRIOR TO INSPECTION.
- CONCRETE DESIGN MIX SHALL BE SUBMITTED TO THE ENGINEER FOR REVIEW AND APPROVAL. ALL CONCRETE SHALL HAVE A 28-DAY MINIMUM COMPRESSIVE STRENGTH OF 4000 PSI UNLESS OTHERWISE SPECIFIED.
- ALL STEEL PIPE AND FITTINGS SHALL BE FURNISHED WITH A SHOP APPLIED HIGH SOLIDS EPOXY COATING ON THE INTERIOR AND EXTERIOR, UNLESS OTHERWISE INDICATED. ALL OTHER EXPOSED STEEL SHALL BE PAINTED WITH A PRE-TREATMENT PRIMER, AN UNDERCOAT AND A FINAL COAT OF PAINT IN ACCORDANCE WITH PIXLEY
- ALL NUTS, BOLTS, AND WASHERS USED TO SECURE UNDERGROUND FITTINGS SHALL BE STAINLESS STEEL AFTER INSTALLATION, ALL STEEL HARDWARE SHALL BE COATED WITH A RUST PREVENTATIVE, WRAPPED WITH MIL POLYETHYLENE SHEETING, AND SECURE WITH PVC TAPE.
- 10. THRUST RESTRAINTS TO BE PROVIDED AT ALL PIPELINE BENDS, WHETHER OR NOT SHOWN ON THE PLANS.
- ALL CONSTRUCTION SHALL BE PERFORMED IN ACCORDANCE WITH APPLICABLE HEALTH AND SAFETY LAWS OF THE STATE OF CALIFORNIA AND CAL/OSHA STANDARDS.
- 12. TRENCH BACKFILL AND CANAL EMBANKMENTS SHALL BE COMPACTED IN ACCORDANCE WITH THE
- 13. CONTRACTOR WILL BE RESPONSIBLE FOR THE REPAIR OF ALL PIPELINE CRACKS, WHICH DEVELOP DURING CONSTRUCTION OF IMPROVEMENTS AFFECTING EXISTING FACILITIES.
- CONCRETE VAULTS AND BOXES MAY BE PURCHASED FROM A PRECAST MANUFACTURER OR CONTRACTOR MAY CONSTRUCT THE STRUCTURES IF STRUCTURAL CALCULATIONS AND DESIGN IS APPROVED BY THE PIXLEY IRRIGATION DISTRICT AND THE ENGINEER.
- 16. ALL EXCESS MATERIAL AND/OR DEBRIS SHALL BE REMOVED UPON COMPLETION OF INSTALLATION.
- 17. CONTRACTOR SHALL BE RESPONSIBLE FOR PROVIDING ADEQUATE DUST CONTROL AT ALL TIMES.
- 18. A 12' EMERGENCY ACCESS CROSSING SHALL BE MAINTAINED AT ALL PAVED COUNTY ROAD CROSSINGS FOR
- COORDINATION WITH SOUTHERN CALIFORNIA EDISON (SCE) AND THE GAS COMPANY WILL BE NECESSARY FOR POWER POLE AND GAS LINE RELOCATIONS, RESPECTIVELY.
- 20. IF UNSUITABLE MATERIAL IS ENCOUNTERED DURING EXCAVATION, THE CONTRACTOR SHALL CONSULT THE
- 21. CONTRACTOR SHALL OVER EXCAVATE A MINIMUM 12" AND COMPACT TO THE SPECIFIED RELATIVE COMPACTION
- 22. TRAFFIC CONTROL PLANS ARE TO BE APPROVED BY TULARE COUNTY PRIOR TO ROAD CROSSING ACTIVITIES.
- 23. THE CONTRACTOR WILL WORK WITH LANDOWNERS TO MODIFY EXISTING PRIVATE IRRIGATION SYSTEMS LOCATED WITHIN THE PROJECT RIGHT OF WAY.
- 24. STATION AND ELEVATION INFORMATION ON PLAN AND PROFILE DRAWINGS ARE PROVIDED AT THE EDGES OF

DISTRICT IRRIGATION . ULARE COUN GENERAL 4 CANAL

COPYR ENGINE FINCINE Inc. ex Inc. ex other other other other plans of plans

CONSTRUCTION 1/26/2022

-ATERAL PIXLEY

MATT KLINCHUCH

DESIGN ENGINEER ICENSE NO: ORAFTED BY: CBC CHECKED BY

DATE: 01/26/2022 JOB NO: 315920002 OJECT NO: 315920002 PHASE: DES

ORIGINAL SCALE SHOWN IS ONE INCH. ADJUST SCALE FOR REDUCED OR ENLARGED PLANS SHEET 1

86 **1** OF

APPROVALS

DATE

DATE

DATE

ERIC LIMAS GENERAL MANAGER

MIKE BATTLES

OPERATIONS MANAGER

| | OUEET INDEX |
|--------------------|--|
| CHEET NO | SHEET INDEX |
| SHEET NO. GENERAL | DESCRIPTION |
| 1 | COVER |
| 2 | SHEET INDEX AND NOTES |
| 3 | LEGEND AND ABBREVIATIONS |
| 4 LAT-3 PLAN A | OVERALL SITE PLAN |
| 5 | 10+00 - 15+50 |
| 6 | 15+50 - 23+00 |
| 7 | 23+00 - 30+50 |
| 8 | 30+50 - 38+00 |
| LAT 3 SECTION 9 | S STA 12+00 - 16+00 |
| 10 | STA 18+00 - 22+00 |
| 11 | STA 24+00 - 28+00 |
| 12 | STA 30+00 - 34+00 |
| 13 | STA 36+00 - 37+00 |
| LAT 3 SITE PL | ANS WM CANAL AND LAT 3 CANAL HEAD GATE |
| 15 | LAT 3 HEADWALL IMPROVEMENTS |
| | LAN AND PROFILE |
| 16 | 10+00 - 20+00 |
| 17 | 20+00 - 32+00 |
| 18 19 | 32+00 - 44+00 44+00 - 56+00 |
| 20 | 56+00 - 63+90 |
| WM INTERTIE S | |
| 21 | STA 12+00 - 21+00 |
| 22 | STA 24+00 - 33+00 |
| 23 | STA 36+00 - 45+00 STA 48+00 - 57+00 |
| 24 25 | STA 60+00 - 63+00 |
| WM INTERTIE SI | |
| 26 | LAT 3 CANAL AND WM INTERTIE CANAL |
| 27 | AVENUE 112 CROSSING |
| | PLAN AND PROFILE |
| 28 29 | 10+00 - 20+00 20+00 - 32+00 |
| 30 | 32+00 - 44+00 |
| 31 | 44+00 - 56+00 |
| 32 | 56+00 - 68+00 |
| 33 | 68+00 - 80+00 |
| 34 35 | 80+00 - 92+00 92+00 - 104+00 |
| 36 | 104+00 - 114+00 |
| 37 | 114+00 - 126+00 |
| 38 | 126+00 - 138+00 |
| 39 | 138+00 - 150+00 |
| 40 41 | 150+00 - 162+00 162+00 - 170+00 |
| | PLAN AND PROFILE |
| 42 | 169+00 - 180+00 |
| 43 | 180+00 - 192+00 |
| 44 | 192+00 - 204+00 |
| 45 46 | 204+00 - 216+00 216+00 - 228+00 |
| LAT 4 SECTION | |
| 47 | STA 12+00 - 17+50 |
| 48 | STA 19+50 - 24+50 |
| 49 | STA 27+00 - 32+00 |
| 50 51 | STA 34+50 - 39+50 STA 42+00 - 47+00 |
| 52 | STA 49+50 - 54+50 |
| 53 | STA 57+00 - 62+00 |
| 54 | STA 65+00 - 69+50 |
| 55 | STA 72+00 - 77+00 |
| 56 57 | STA 79+50 - 84+50 STA 87+00 - 92+00 |
| 58 | STA 94+50 - 99+50 |
| 59 | STA 102+00 - 107+00 |
| 60 | STA 109+50 - 114+50 |
| 61 | STA 123+50 - 127+00 |
| 62 | STA 129+50 - 134+50 |
| | |

| 63 | STA 137+00 - 142+00 |
|--------------|---|
| 64 | STA 144+50 - 149+50 |
| 65 | STA 152+00 - 157+00 |
| 66 | STA 159+50 - 164+50 |
| 67 | STA 167+00 - 169+00 |
| LAT 4 SITE P | LANS |
| 68 | ROAD 112 CROSSING |
| 69 | ROAD 108 CROSSING |
| 70 | ROAD 104 CROSSING |
| 71 | ROAD 100 CROSSING |
| 72 | UPSTREAM ROAD 96 CROSSING |
| 73 | DOWNSTREAM ROAD 96 CROSSING |
| 74 | ROAD 92 DROP STRUCTURE |
| 75 | ROAD 88 CROSSING |
| 76 | ROAD 84 CROSSING |
| 77 | ROAD 80 CROSSING |
| STRUCTURAL | DETAILS |
| 78 | TYP ROAD CROSSING DIMENSIONS |
| 79 | TYP ROAD CROSSING REINFORCING |
| 80 | LATERAL 3 DIVERSION STRUCTURE DIMENSIONS |
| 81 | LATERAL 3 DIVERSION STRUCTURE REINFORCING |
| 82 | ROAD 92 DROP STRUCTURE DIMENSIONS |
| 83 | ROAD 92 DROP STRUCTURE REINFORCING |
| DETAILS | |
| 84 | DETAILS 1 |
| 85 | DETAILS 2 |
| 86 | DETAILS 3 |


NOT FOR CONSTRUCTION 1/26/2022 LATERAL 4 CANAL PROJECT PIXLEY IRRIGATION DISTRICT TULARE COUNTY GENERAL DESIGN ENGINEER:
MATT KLINCHUCH
LICENSE NO:
83357
DRAFTED BY: CHECKED BY:
CBC

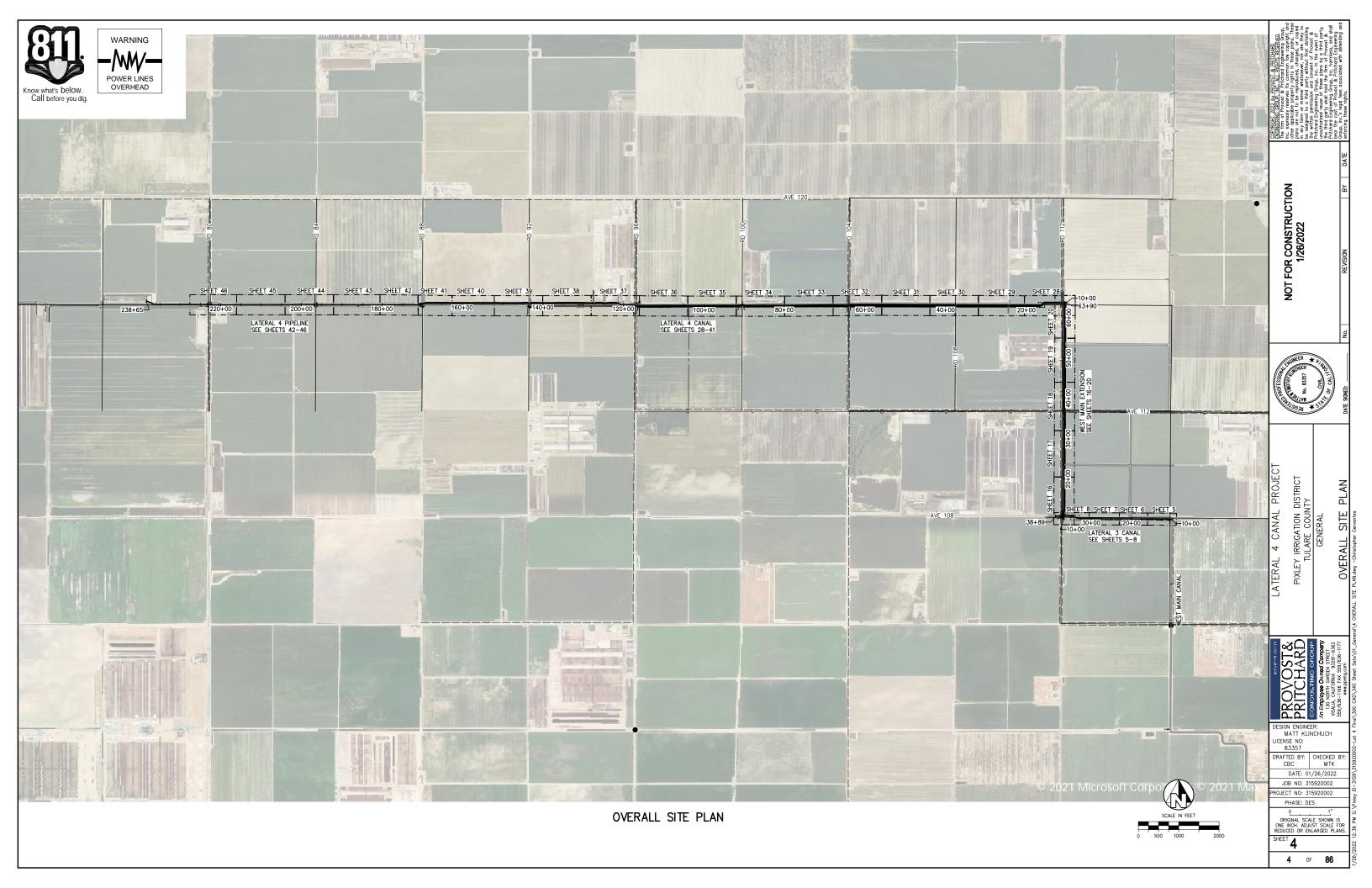
DATE: 01/26/2022
JOB NO: 315920002
PROJECT No: 315920002

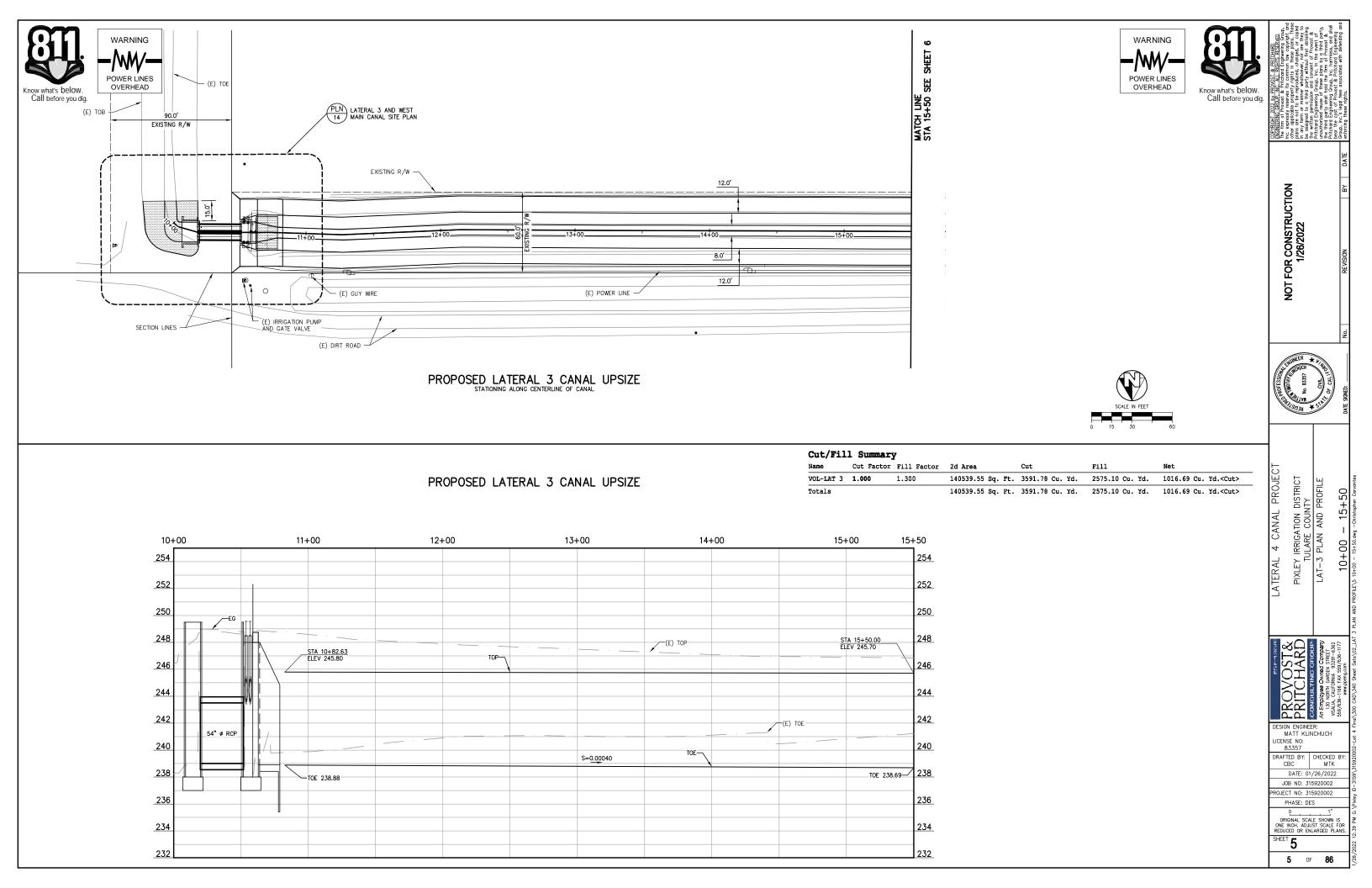
SHEET INDEX AND NOTES NDEX AND NOTES. dwg - Christopher Cervantes

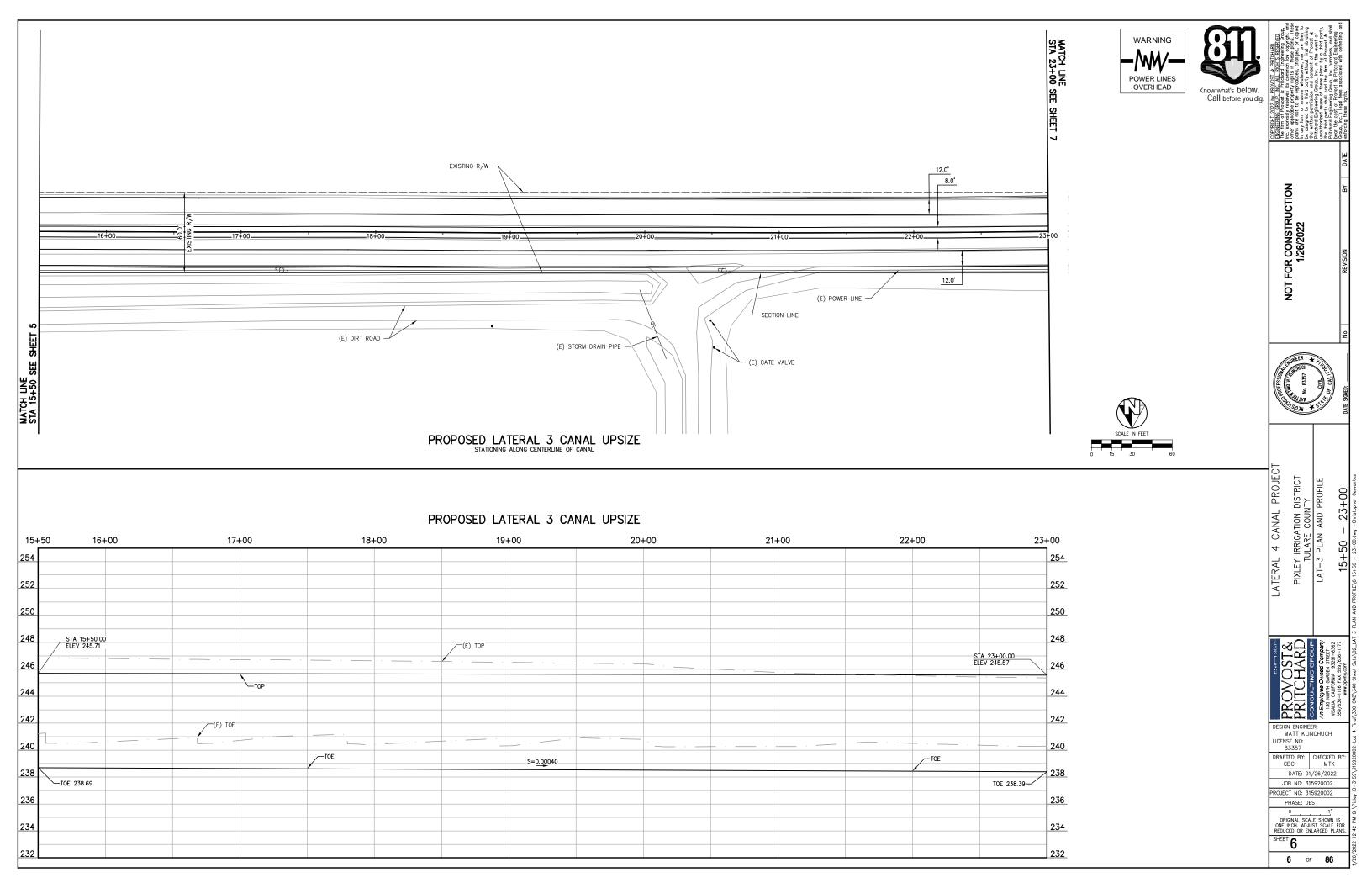
PROJECT NO: 315920002 PHASE: DES


Q _______1"
ORIGINAL SCALE SHOWN IS
ONE INCH. ADJUST SCALE FOR
REDUCED OR ENLARGED PLANS.
SHEET 2

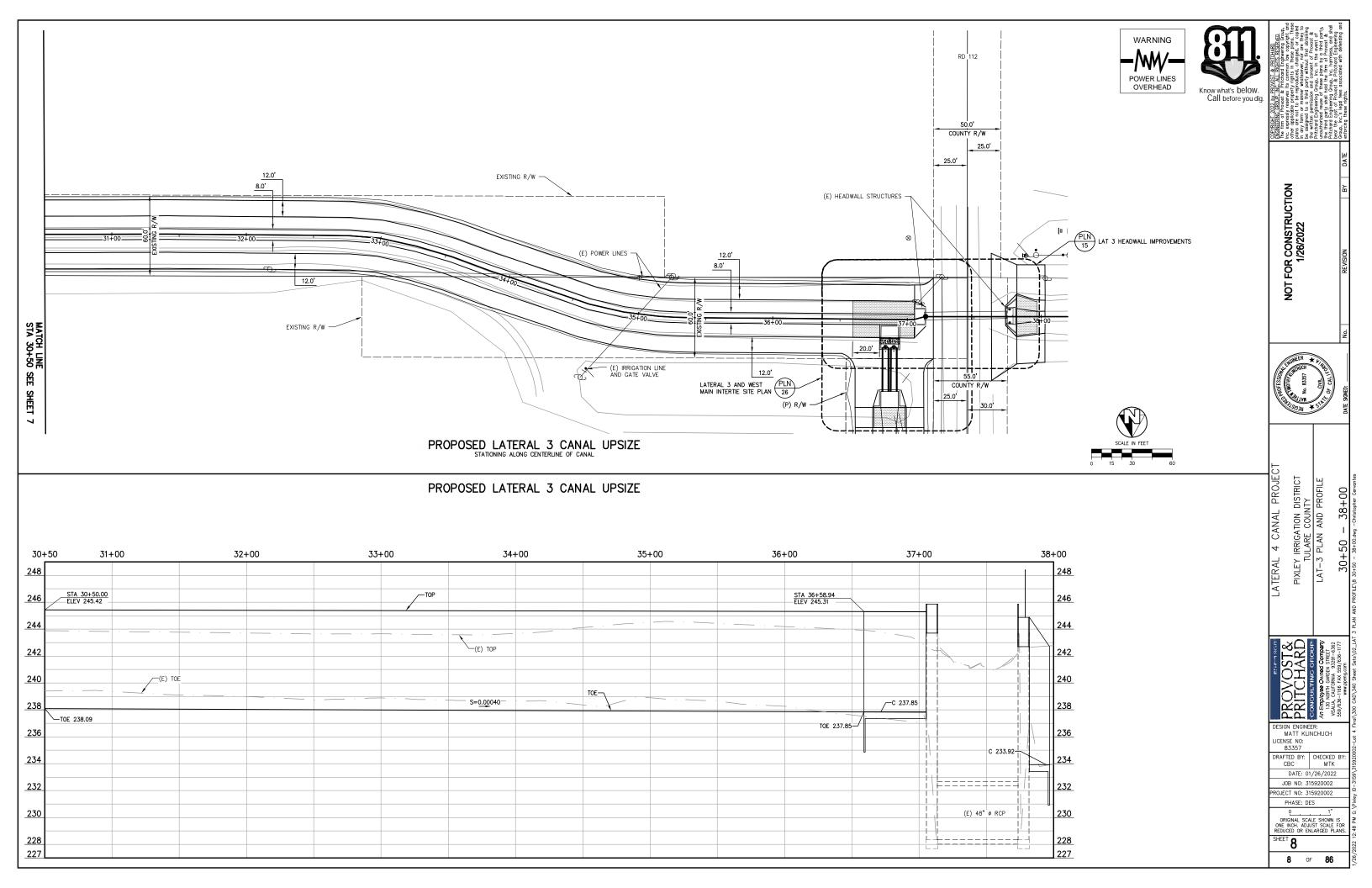


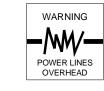






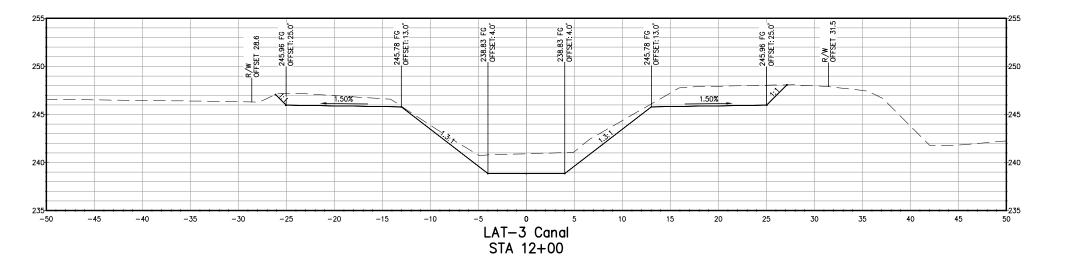


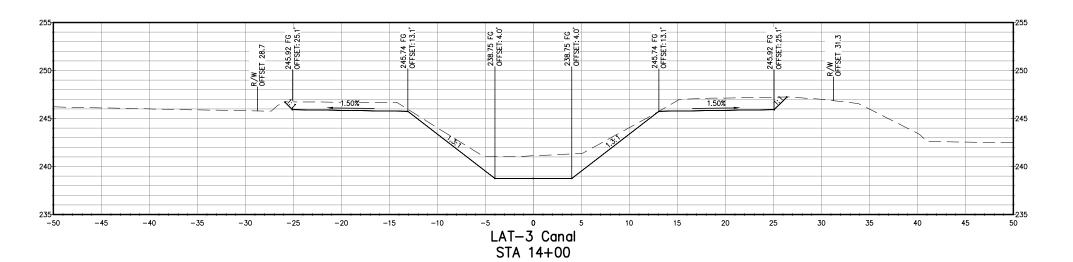


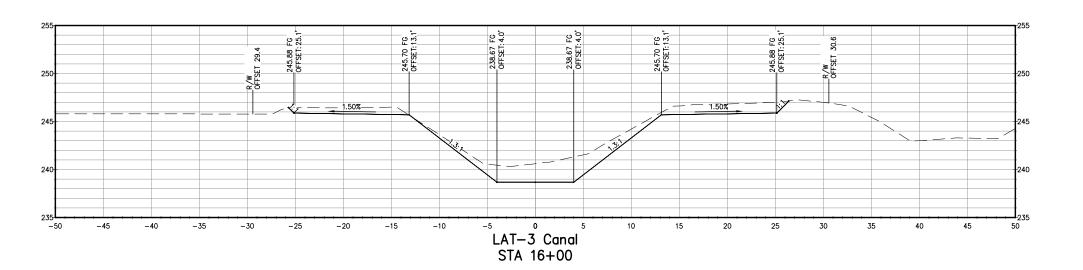














PIXLEY IRRIGATION DISTRICT TULARE COUNTY LAT 3 SECTIONS

12+00 - 16+00 -00.dwg -Christopher Cervantes

LATERAL 4 CANAL PROJECT

DESIGN ENGINEER: MATT KLINCHUCH LICENSE NO: 83357

DRAFTED BY: CHECKED BY: MTK

DATE: 01/26/2022

JOB NO: 315920002


ROJECT NO: 315920002 PHASE: DES

SHEET 9













PIXLEY IRRIGATION DISTRICT TULARE COUNTY LAT 3 SECTIONS

LATERAL 4 CANAL PROJECT

DESIGN ENGINEER: MATT KLINCHUCH LICENSE NO: 83357

DRAFTED BY: CHECKED BY: MTK

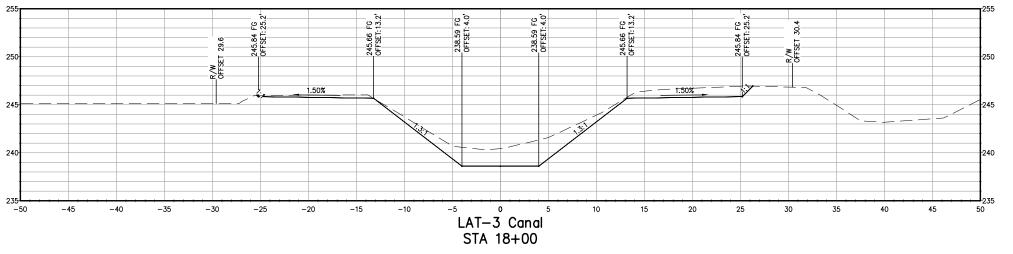
DATE: 01/26/2022

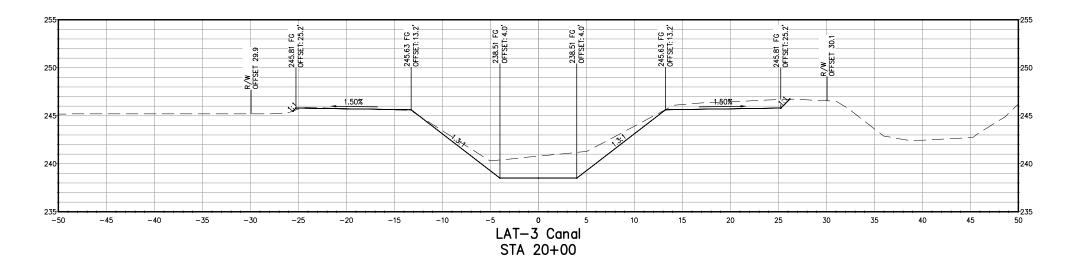
JOB NO: 315920002

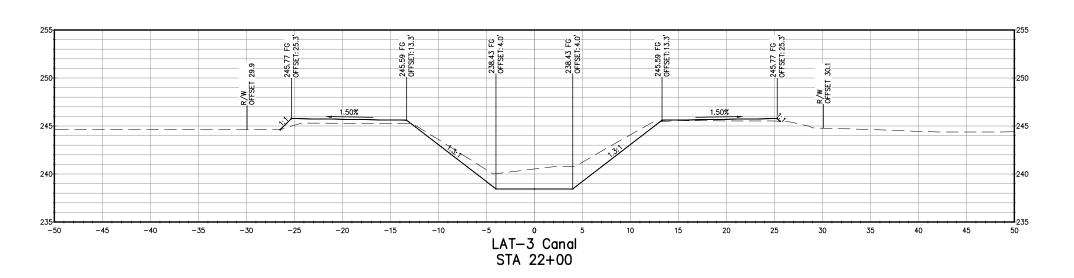
ROJECT NO: 315920002

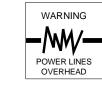
PHASE: DES

SHEET 10 10 OF 86



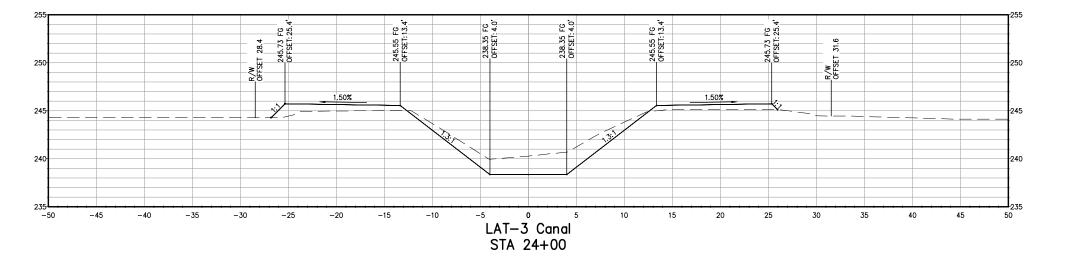


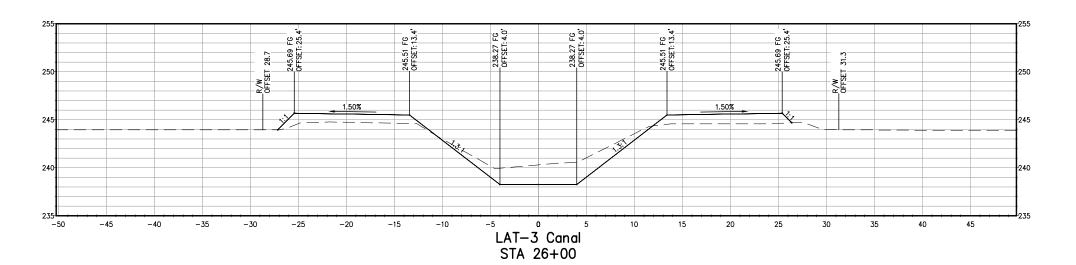


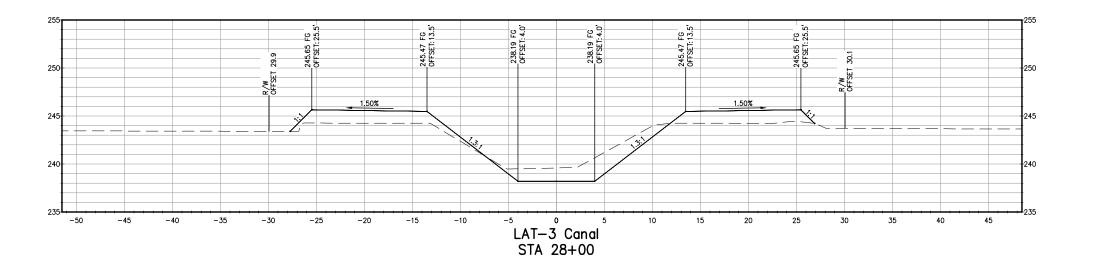














LATERAL 4 CANAL PROJECT

PIXLEY IRRIGATION DISTRICT TULARE COUNTY LAT 3 SECTIONS

T & COUP COMPANY REET SIGNAL S

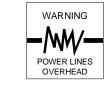
| T E | PROVOS PRITCHA | CONSULTING GR | An Employee Owned Co | 130 NORTH GARDEN STE VISALIA, CALIFORNIA 9329 | 559/636-1166 FAX 559/6; | |
|------------------|-------------------|---------------|----------------------|--|-------------------------|--|
| DESIGN ENGINEER: | | | | | | |
| MATT KLINCHUCH | | | | | | |

LICENSE NO: 83357 DRAFTED BY: CHECKED BY: CBC MTK

DATE: 01/26/2022

JOB NO: 315920002 ROJECT NO: 315920002 PHASE: DES

SHEET 11











PIXLEY IRRIGATION DISTRICT TULARE COUNTY LAT 3 SECTIONS

LATERAL 4 CANAL PROJECT

DESIGN ENGINEER: MATT KLINCHUCH LICENSE NO: 83357

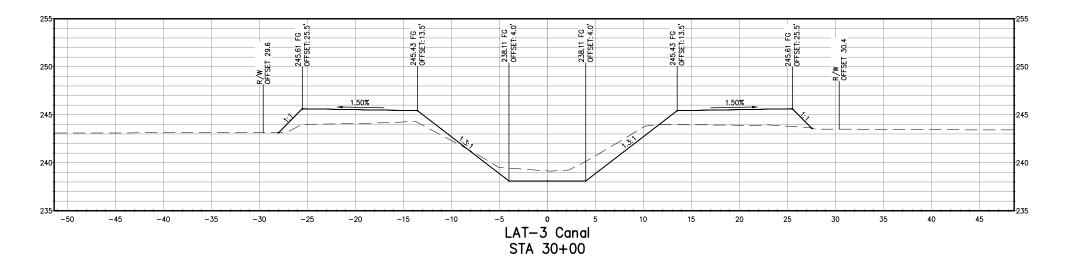
DRAFTED BY: CHECKED BY: MTK

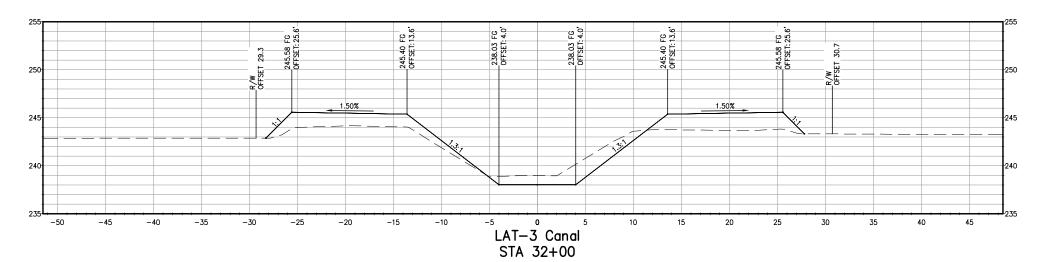
DATE: 01/26/2022

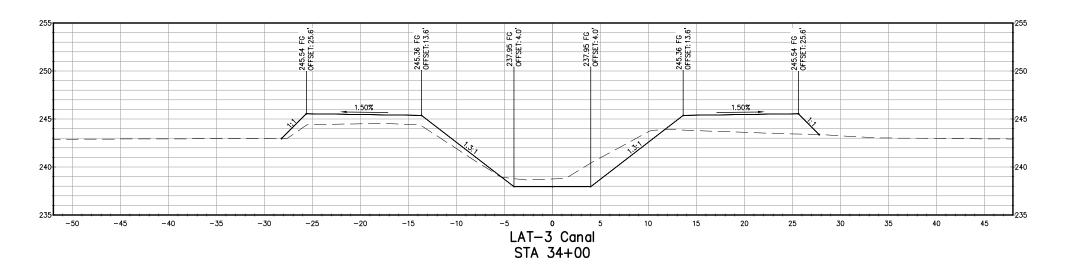
JOB NO: 315920002 ROJECT NO: 315920002

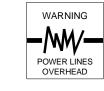
PHASE: DES

SHEET 12



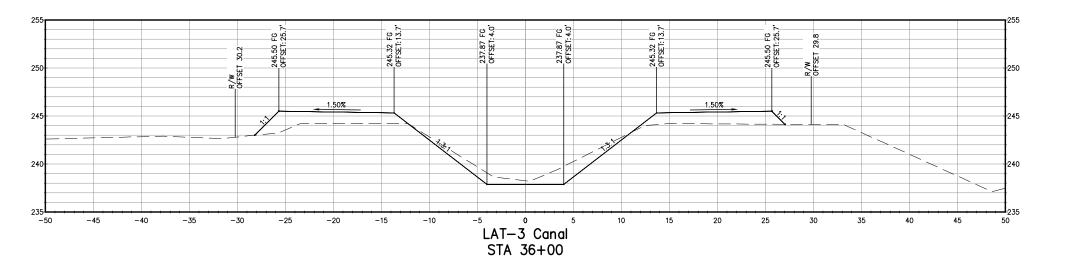


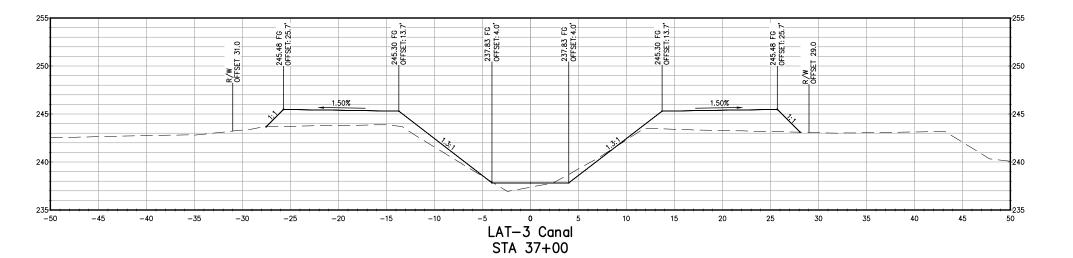














PIXLEY IRRIGATION DISTRICT TULARE COUNTY LAT 3 SECTIONS

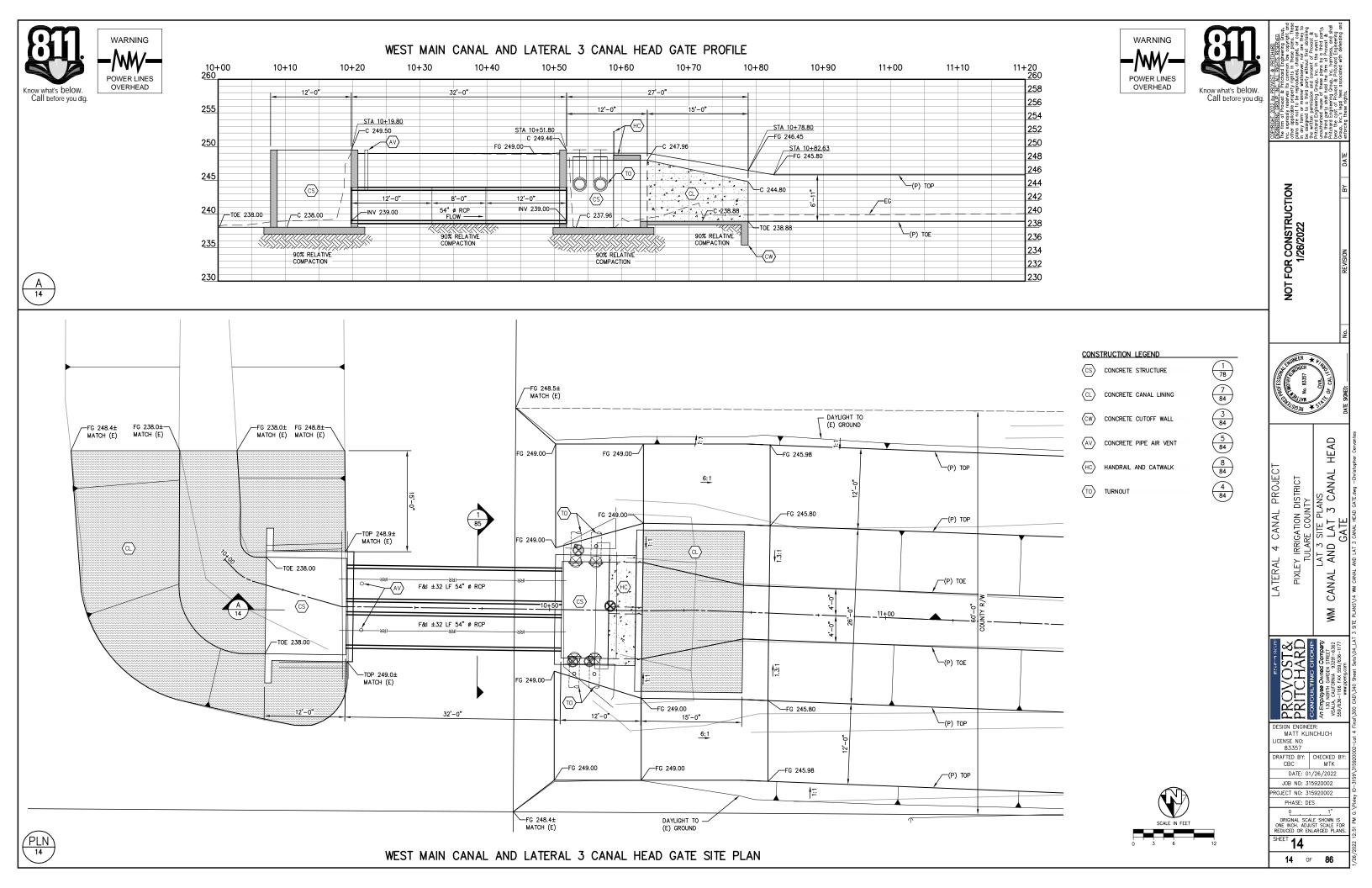
LATERAL 4 CANAL PROJECT

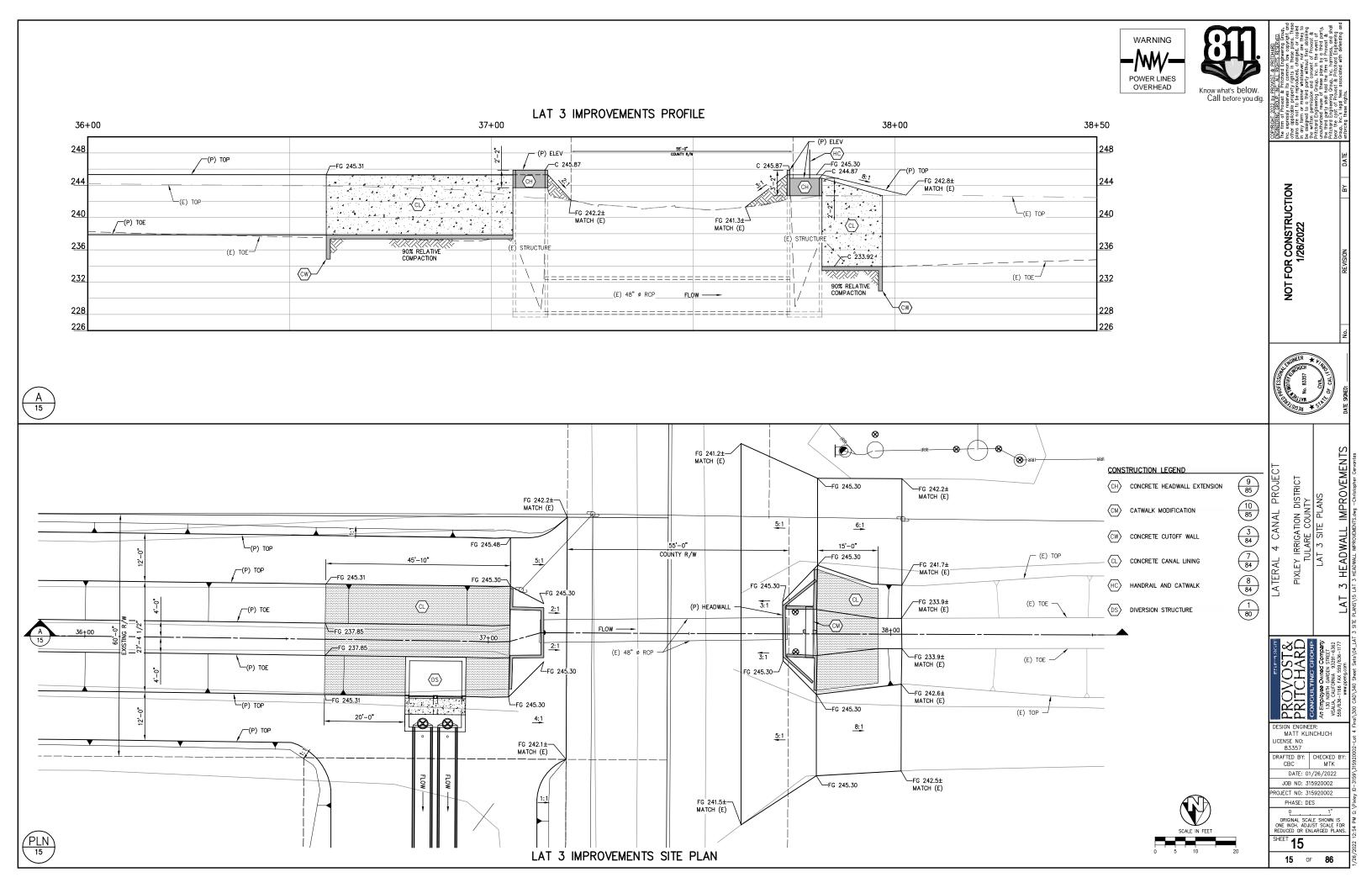
| | \perp | |
|-----------------------|------------------|---------------------------|
| PROVOST& PRITCHARD | CONSULTING GROUP | An Employee Owned Company |


| R R | An Er 13 13 VISAL 559 /6 | | | |
|---|--------------------------------------|--|--|--|
| DESIGN ENGINE MATT KLI LICENSE NO: 83357 | | | | |
| ORAFTED BY: CBC | CHECKED B MTK | | | |
| DATE: 01/26/2022 | | | | |

JOB NO: 315920002 PROJECT NO: 315920002 PHASE: DES

SHEET 13 13 OF 86






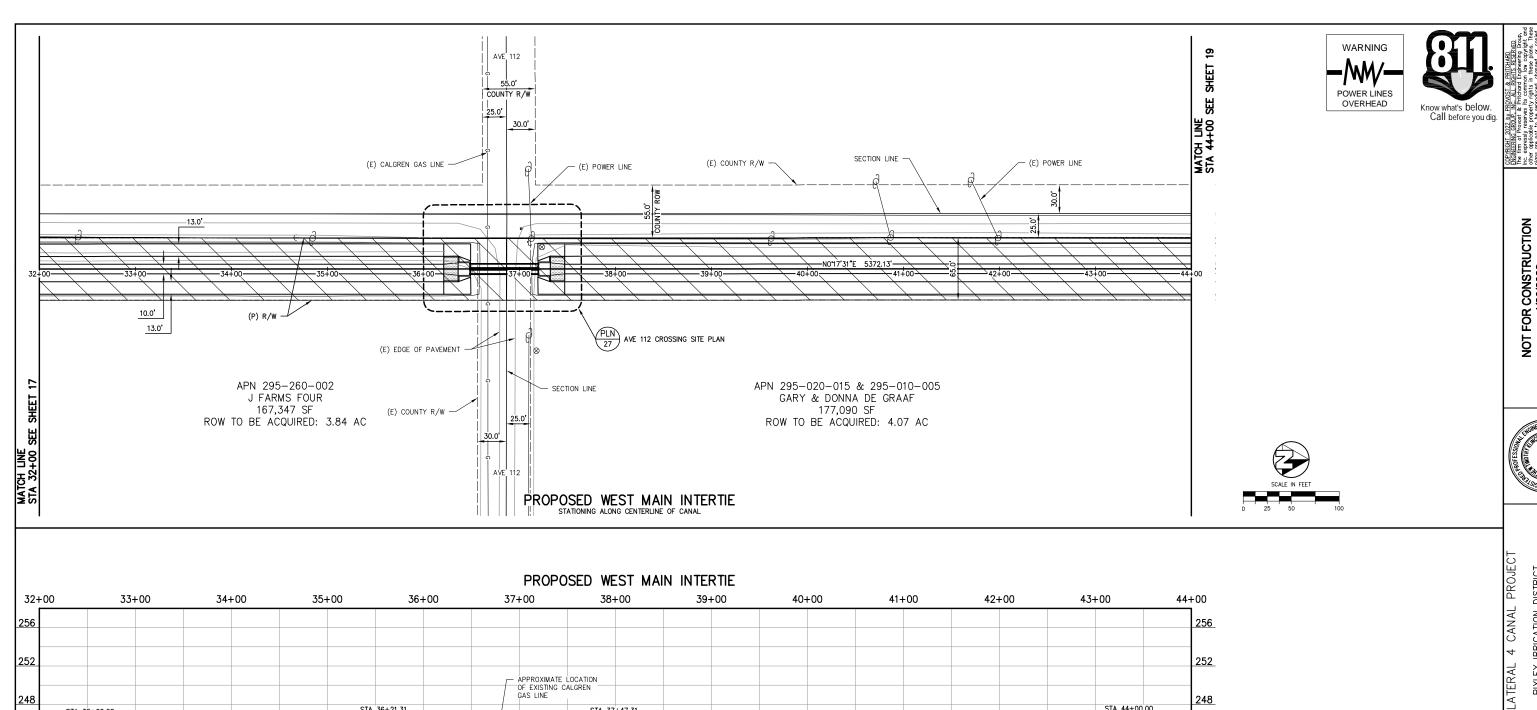



PHASE: DES

SHEET 16

ORIGINAL SCALE SHOWN IS ONE INCH. ADJUST SCALE FOR REDUCED OR ENLARGED PLANS







PIXLEY IRRIGATION DISTRICT TULARE COUNTY MM INTERTIE PLAN AND PROFILE

32+00

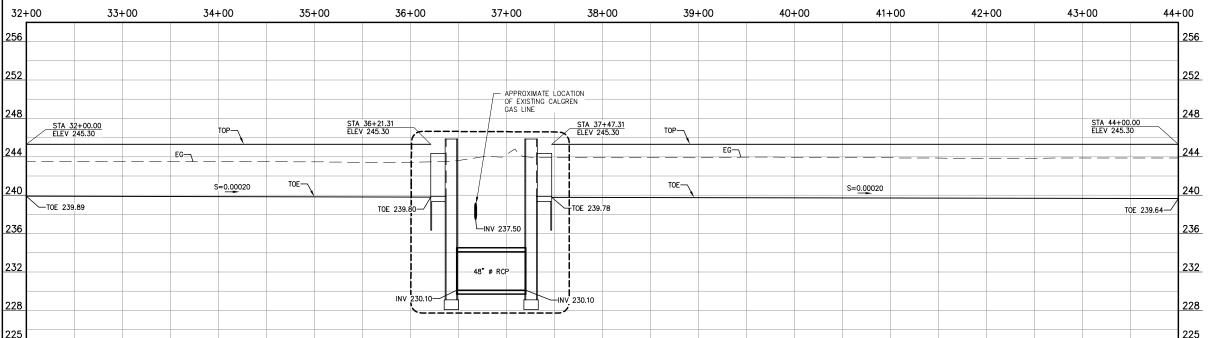
DESIGN ENGINEER: MATT KLINCHUCH LICENSE NO:

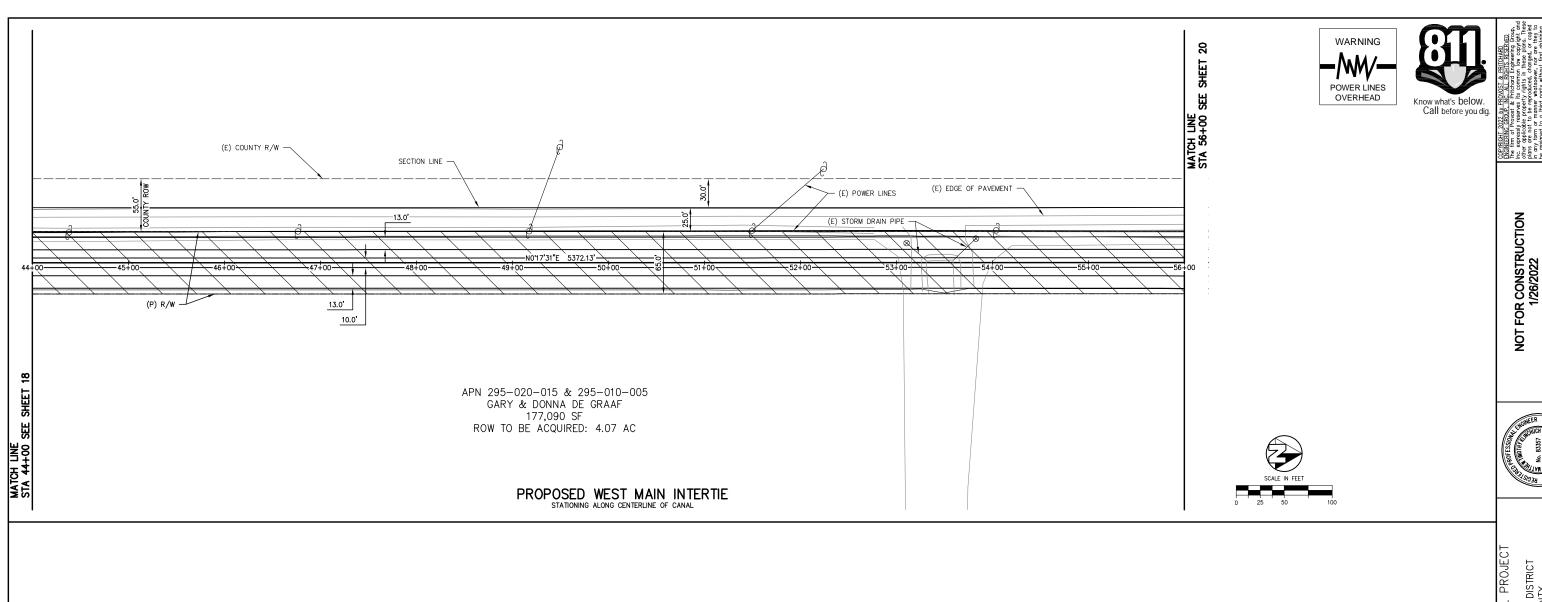
DRAFTED BY: CHECKED BY: CBC MTK

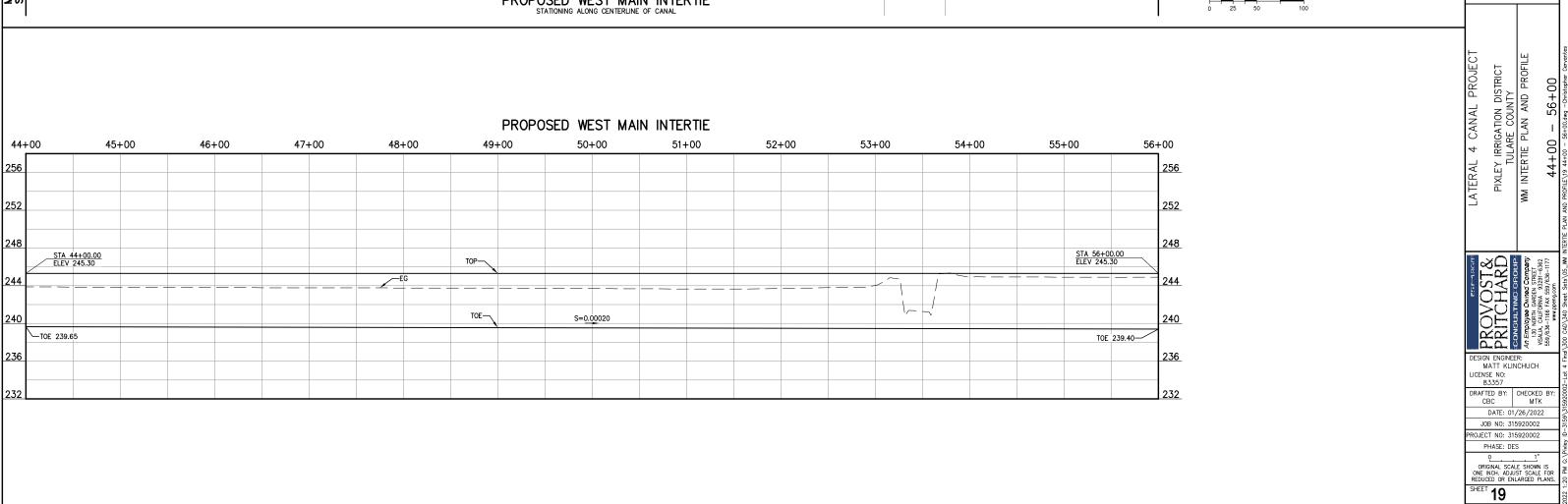
DATE: 01/26/2022 JOB NO: 315920002

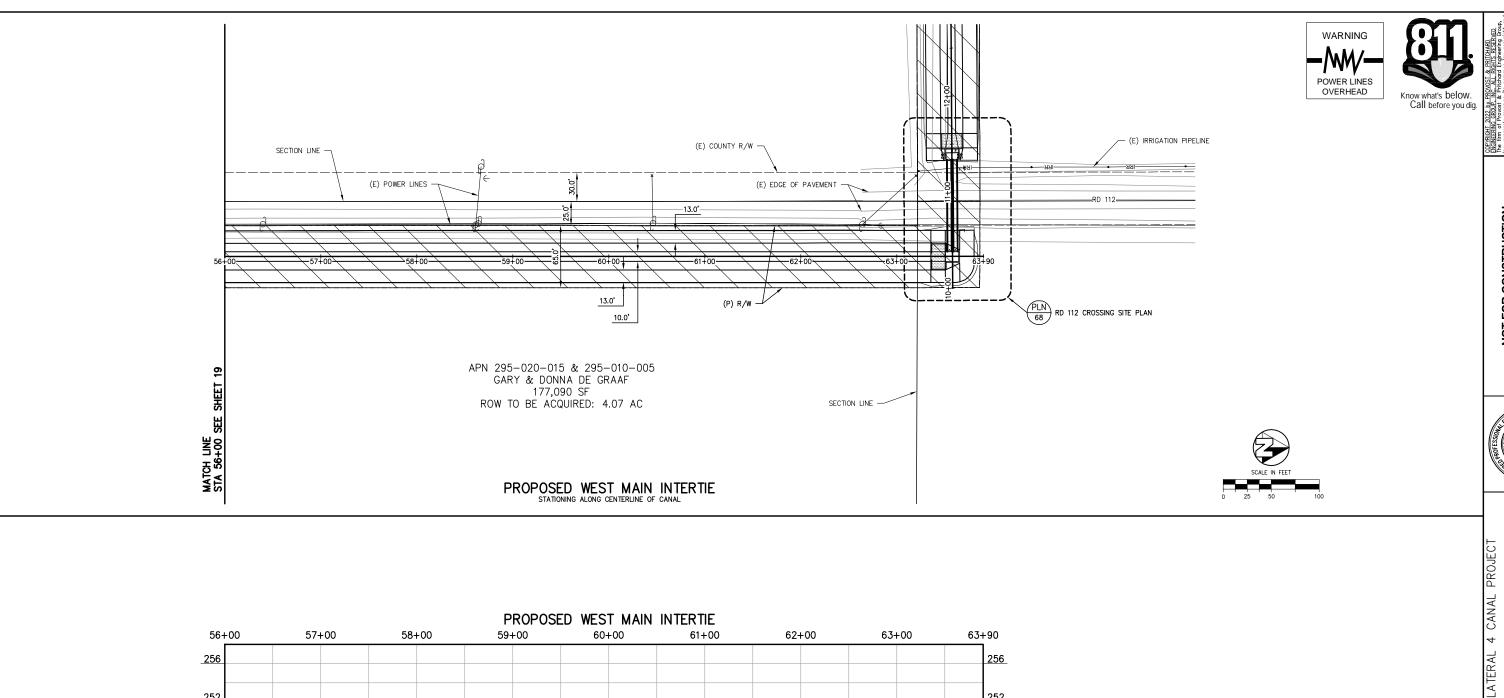
ROJECT NO: 315920002 PHASE: DES

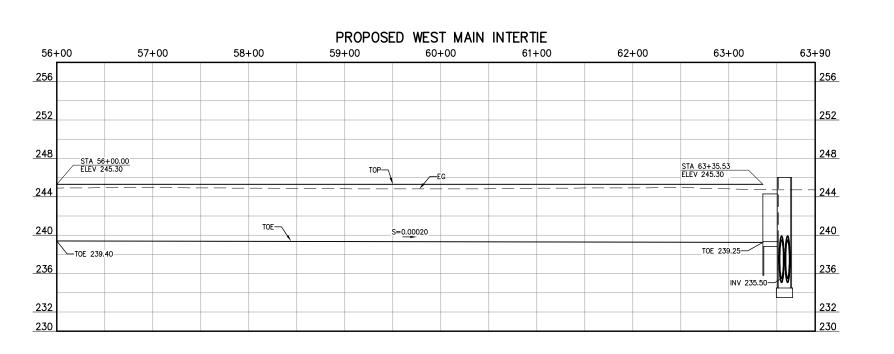
ORIGINAL SCALE SHOWN IS ONE INCH. ADJUST SCALE FOR REDUCED OR ENLARGED PLANS SHEET 18











PIXLEY IRRIGATION DISTRICT TULARE COUNTY WM INTERTIE PLAN AND PROFILE

DESIGN ENGINEER: MATT KLINCHUCH LICENSE NO: 83357

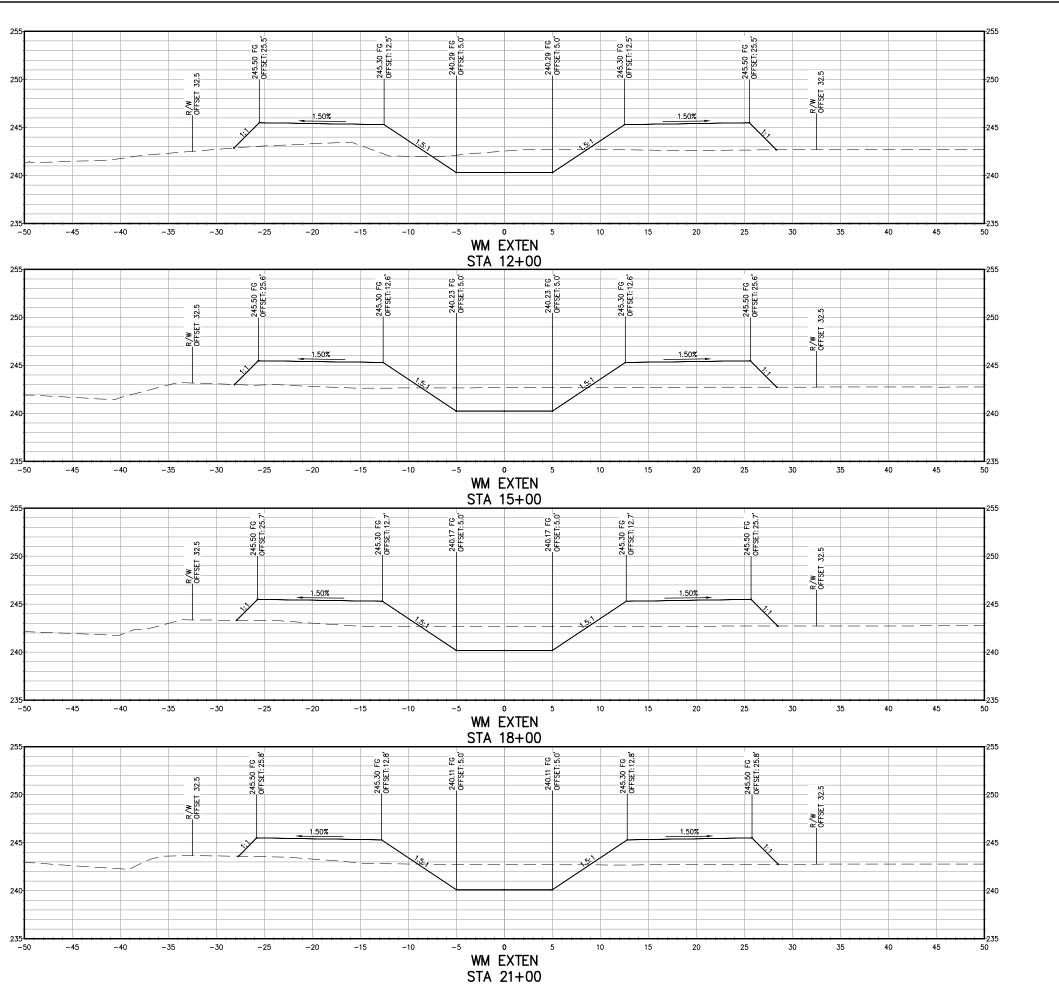
DRAFTED BY: CHECKED BY: CBC MTK DATE: 01/26/2022

JOB NO: 315920002

ROJECT NO: 315920002 PHASE: DES

ORIGINAL SCALE SHOWN IS ONE INCH. ADJUST SCALE FOR REDUCED OR ENLARGED PLANS.

SHEET 20 20 OF 86







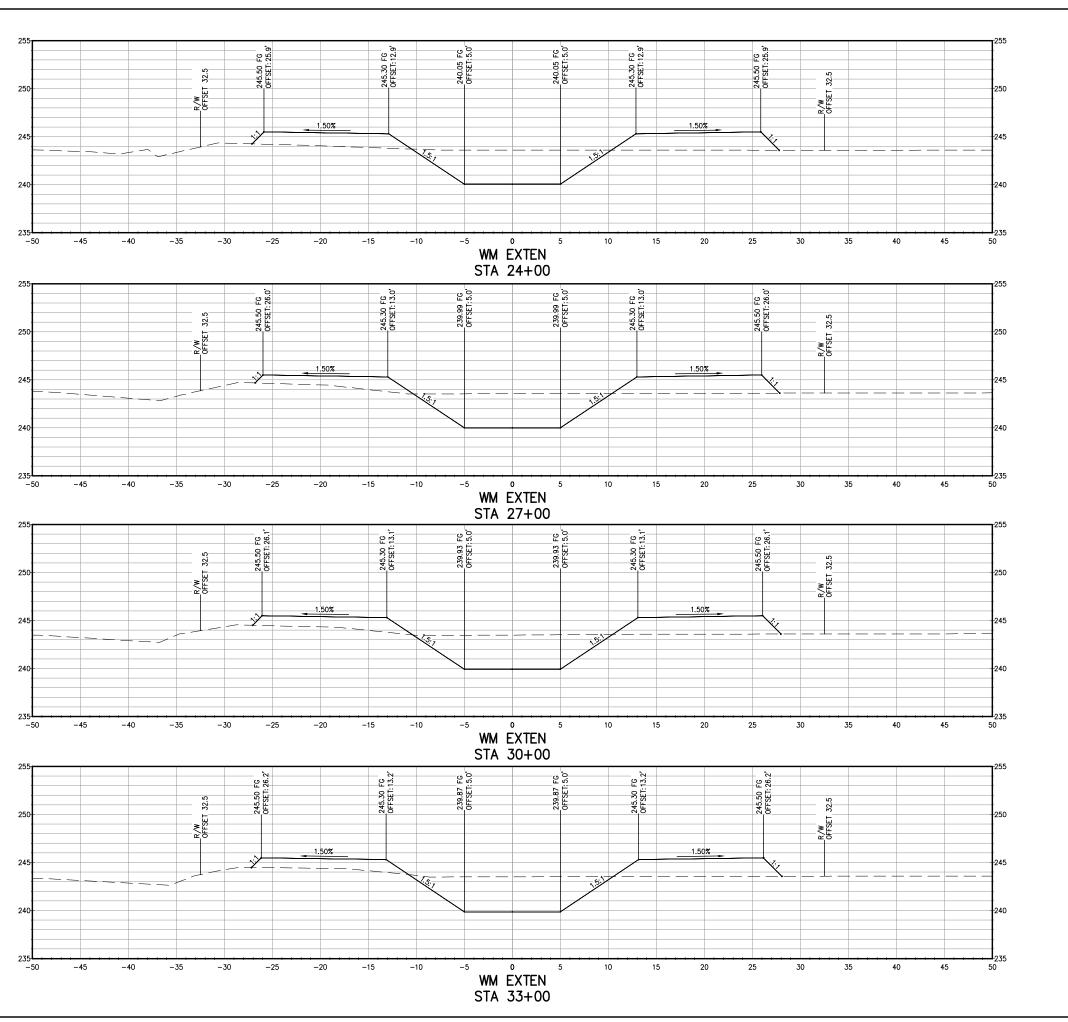


LATERAL 4 CANAL PROJECT

DESIGN ENGINEER: MATT KLINCHUCH LICENSE NO: 83357

JOB NO: 315920002

SHEET 21







LATERAL 4 CANAL PROJECT

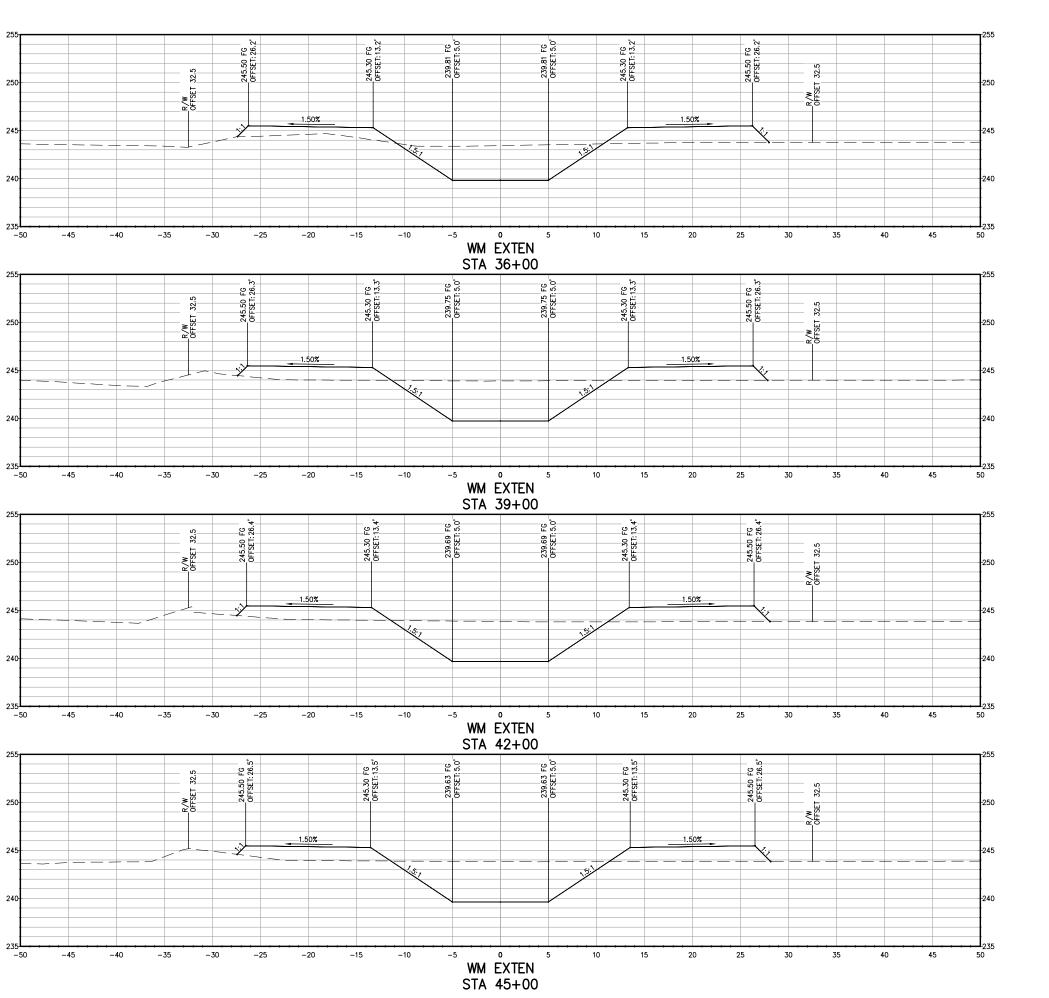
DESIGN ENGINEER: MATT KLINCHUCH LICENSE NO: 83357

DRAFTED BY: CHECKED BY: CBC MTK

DATE: 01/26/2022

JOB NO: 315920002 ROJECT NO: 315920002

SHEET **22**









LATERAL 4 CANAL PROJECT

DESIGN ENGINEER: MATT KLINCHUCH LICENSE NO: 83357

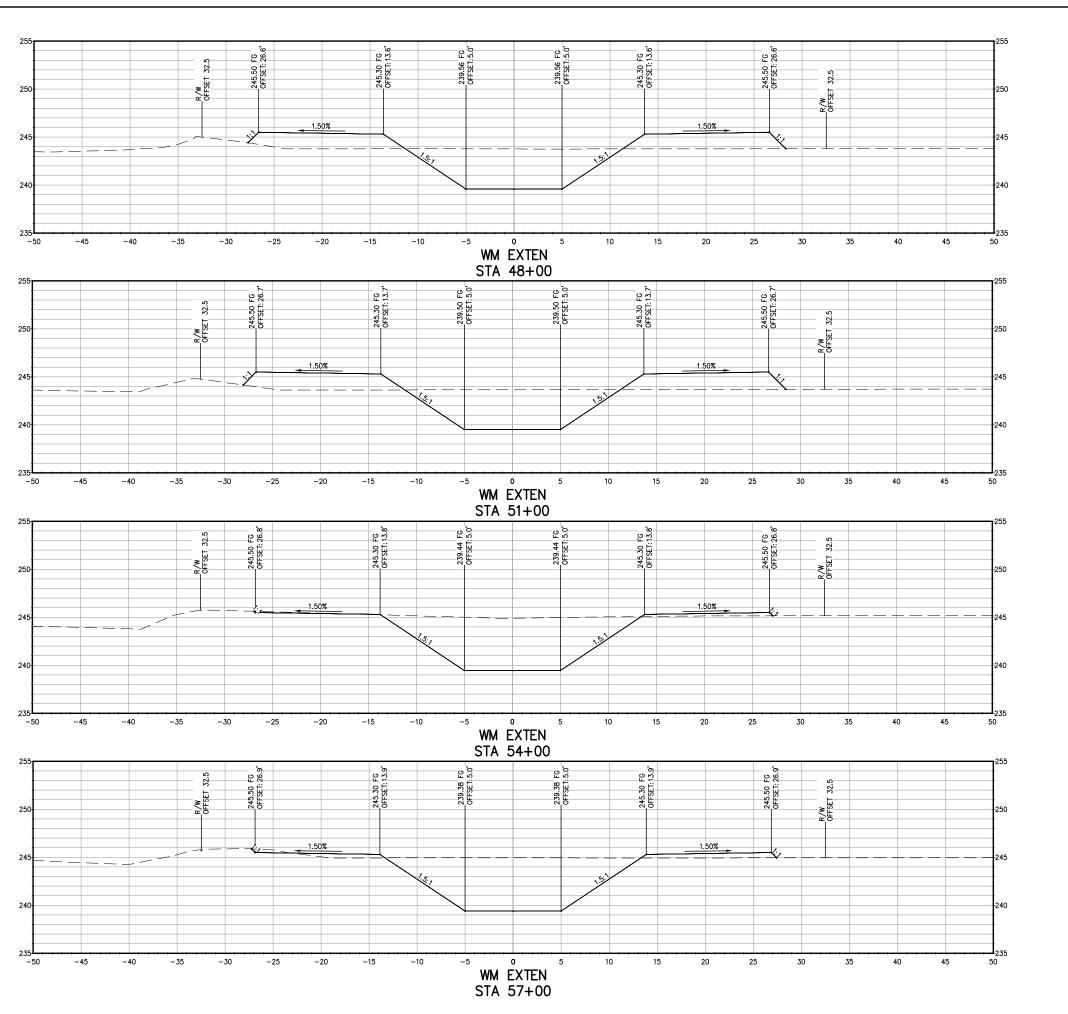
DRAFTED BY: CHECKED BY: CBC MTK

DATE: 01/26/2022

JOB NO: 315920002

ROJECT NO: 315920002

SHEET 23











LATERAL 4 CANAL PROJECT

DESIGN ENGINEER: MATT KLINCHUCH LICENSE NO: 83357

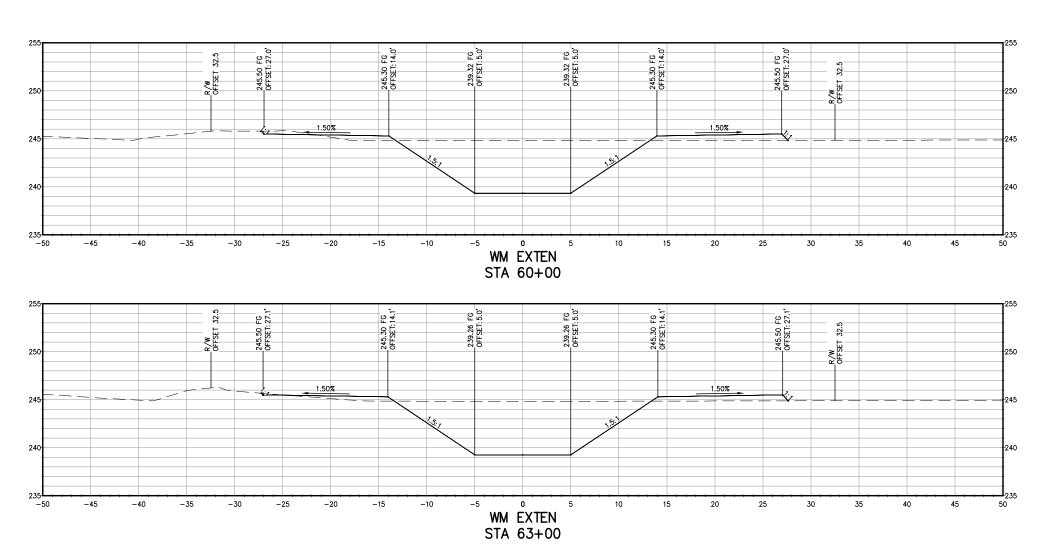
DRAFTED BY: CHECKED BY: CBC MTK

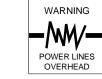
DATE: 01/26/2022

JOB NO: 315920002 ROJECT NO: 315920002

PHASE: DES

SHEET 24







PIXLEY IRRIGATION DISTRICT TULARE COUNTY WM INTERTIE SECTIONS

LATERAL 4 CANAL PROJECT

STA 60+00 - 63+00 STA 60+00 - 63+00 STA 60+00 - 63+00.dwg - Christopher Cervantee

DESIGN ENGINEER: MATT KLINCHUCH LICENSE NO: 83357

DRAFTED BY: CHECKED BY: CBC MTK

DATE: 01/26/2022

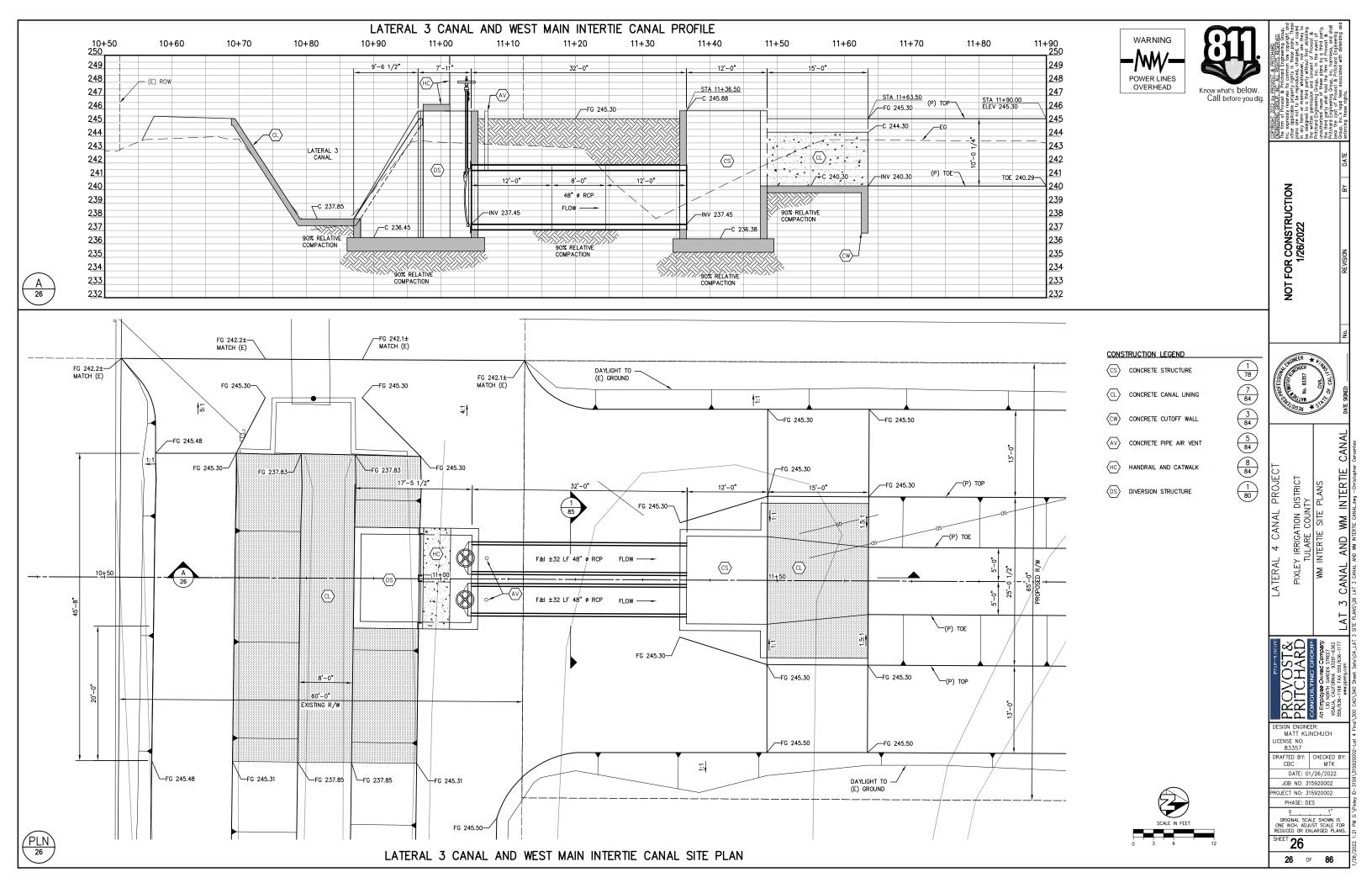
JOB NO: 315920002

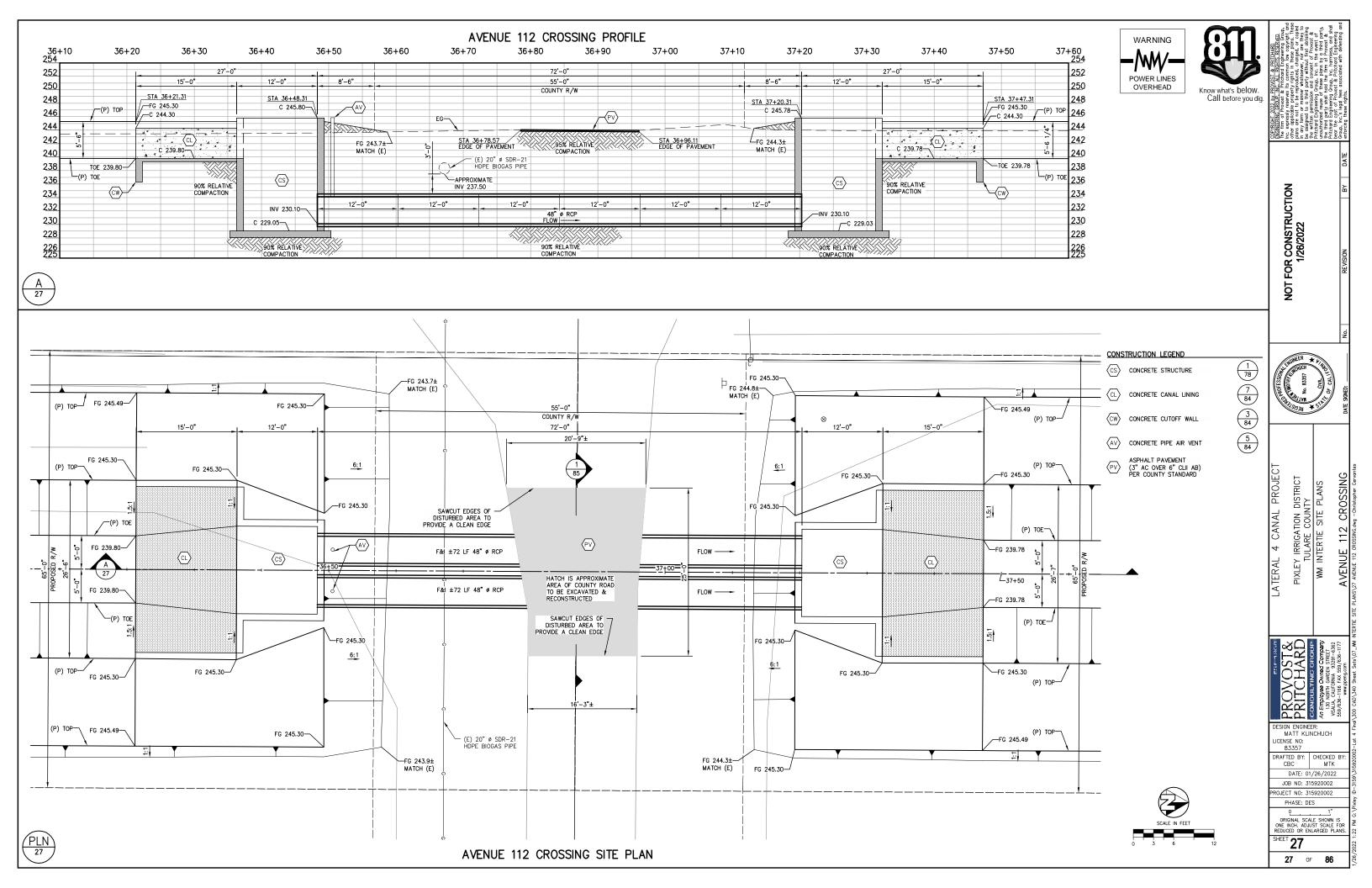
PROJECT NO: 315920002

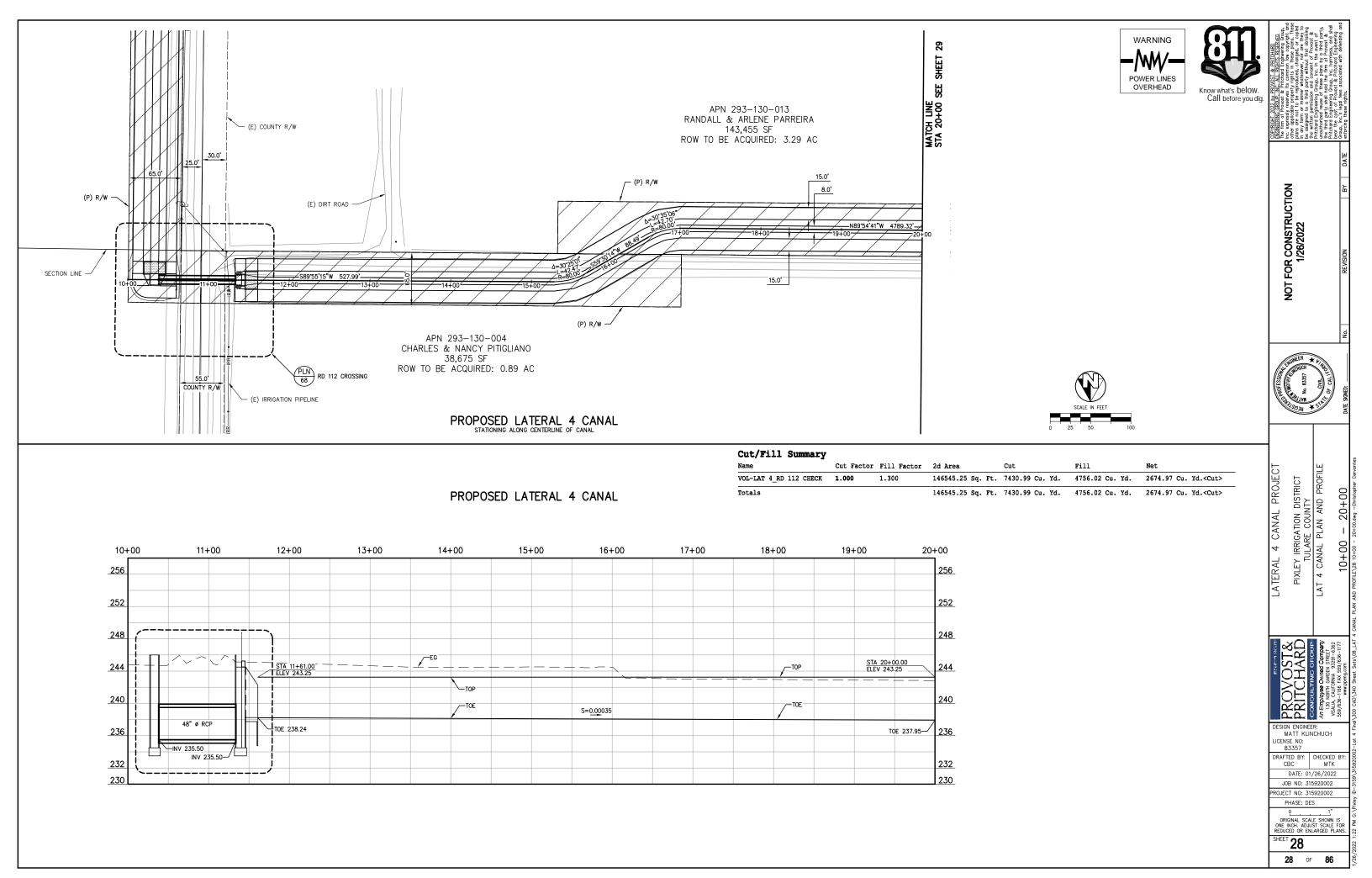
PHASE: DES

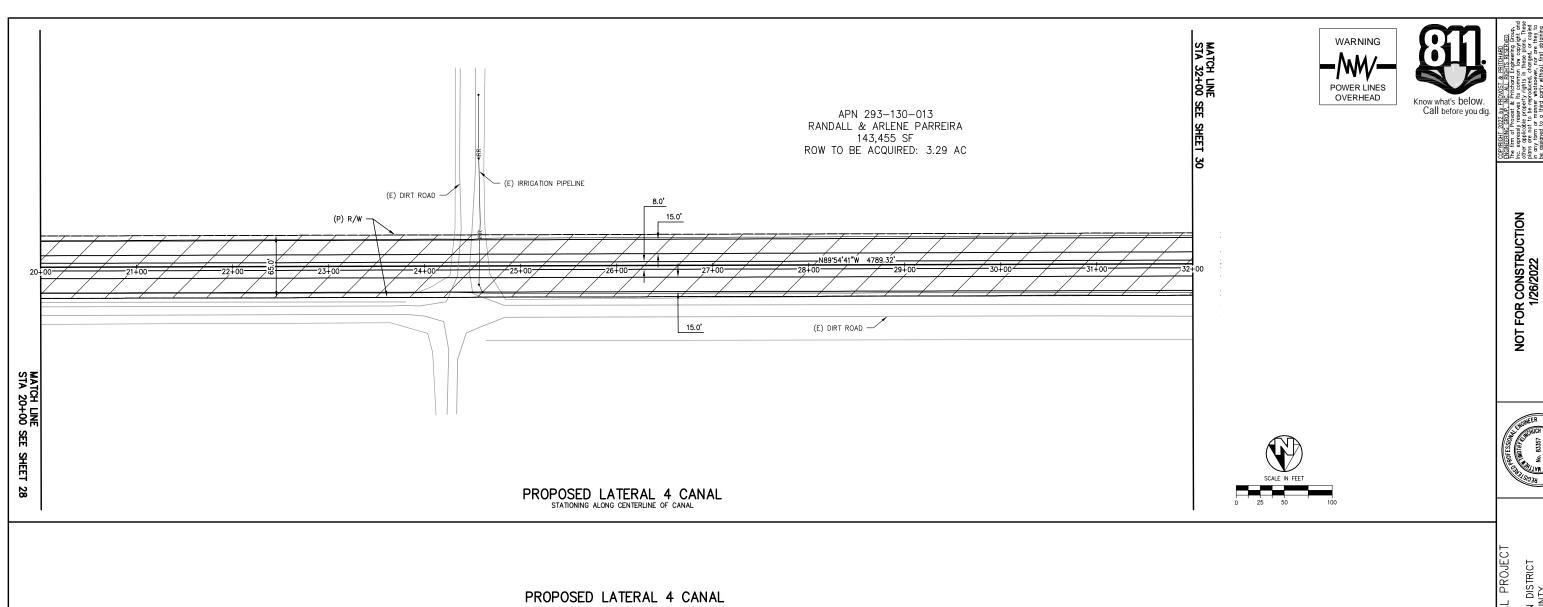
O 1"
ORIGINAL SCALE SHOWN IS
ONE INCH. ADJUST SCALE FOR
REDUCED OR ENLARGED PLANS.

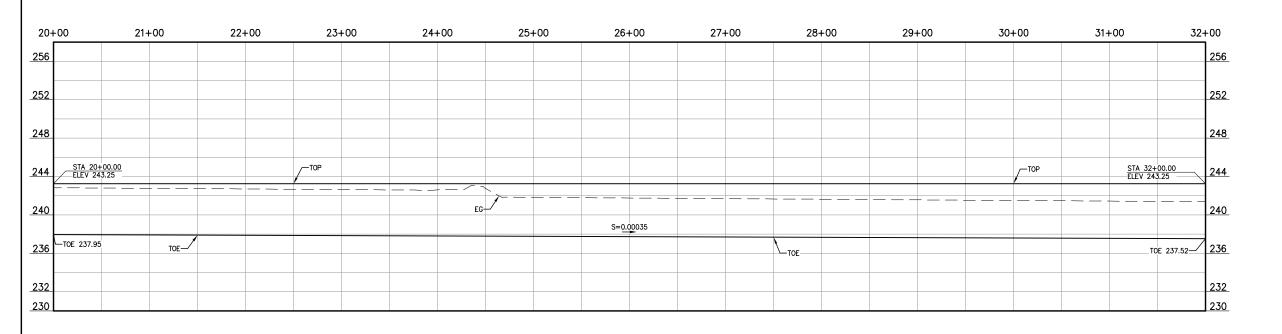
SHEET 25



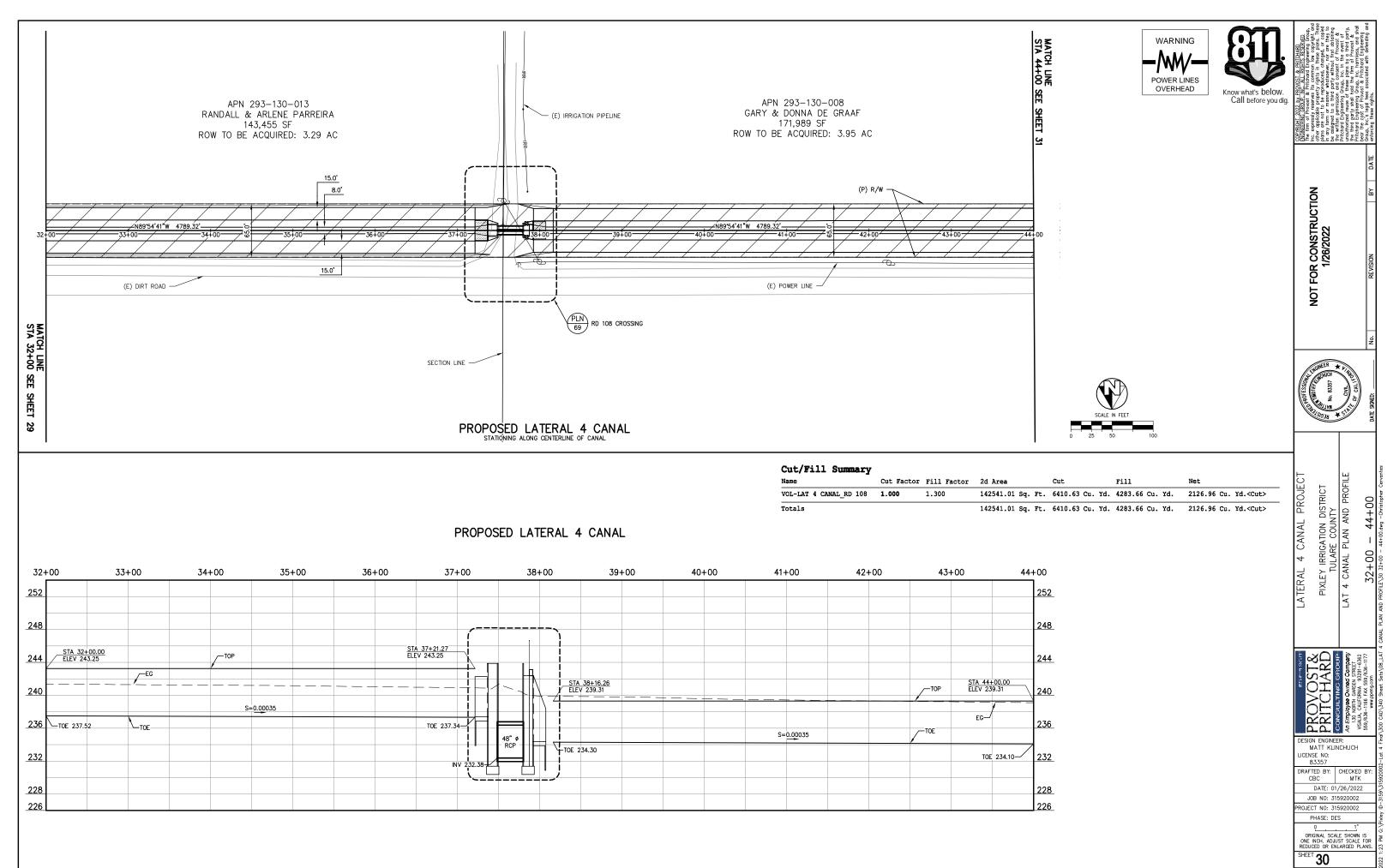


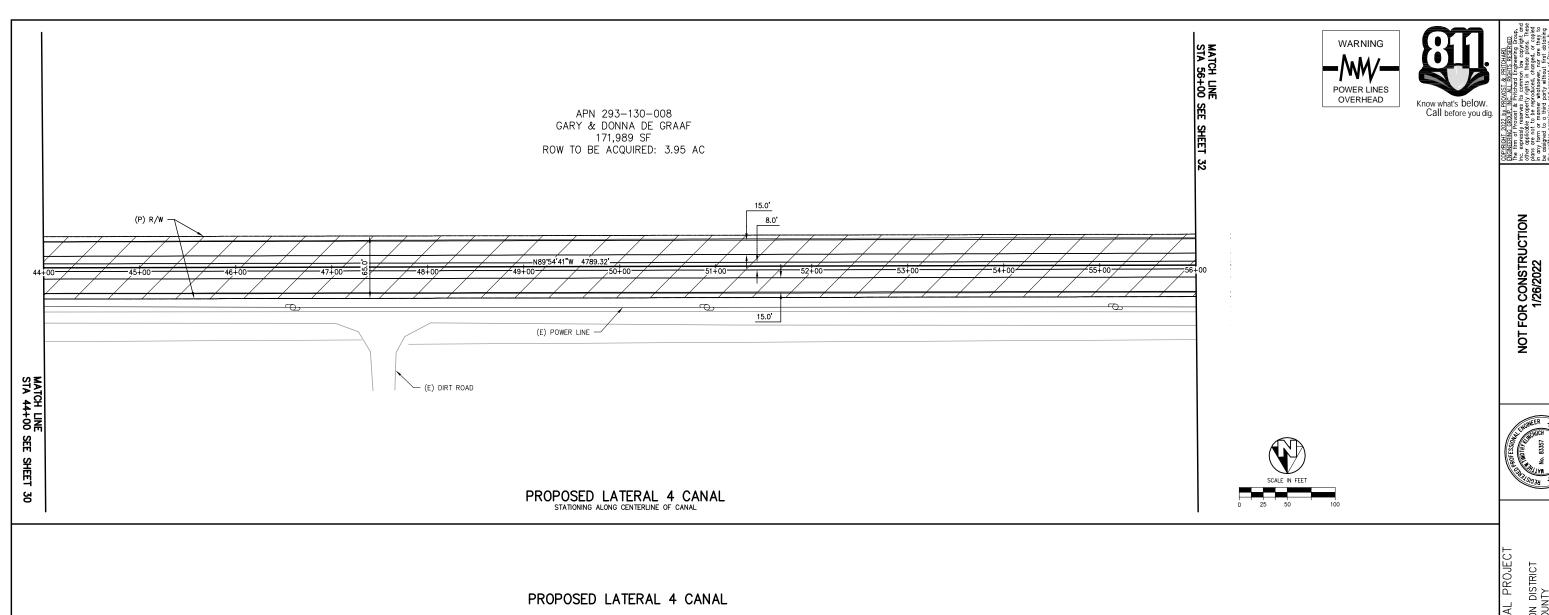


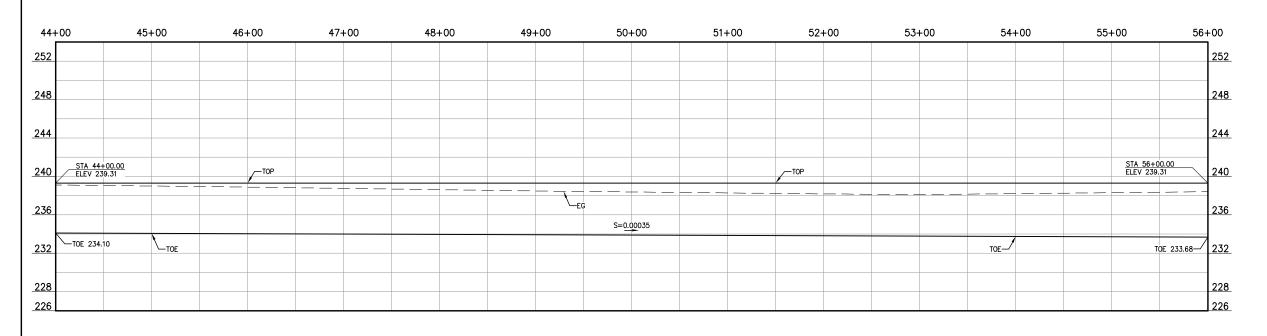




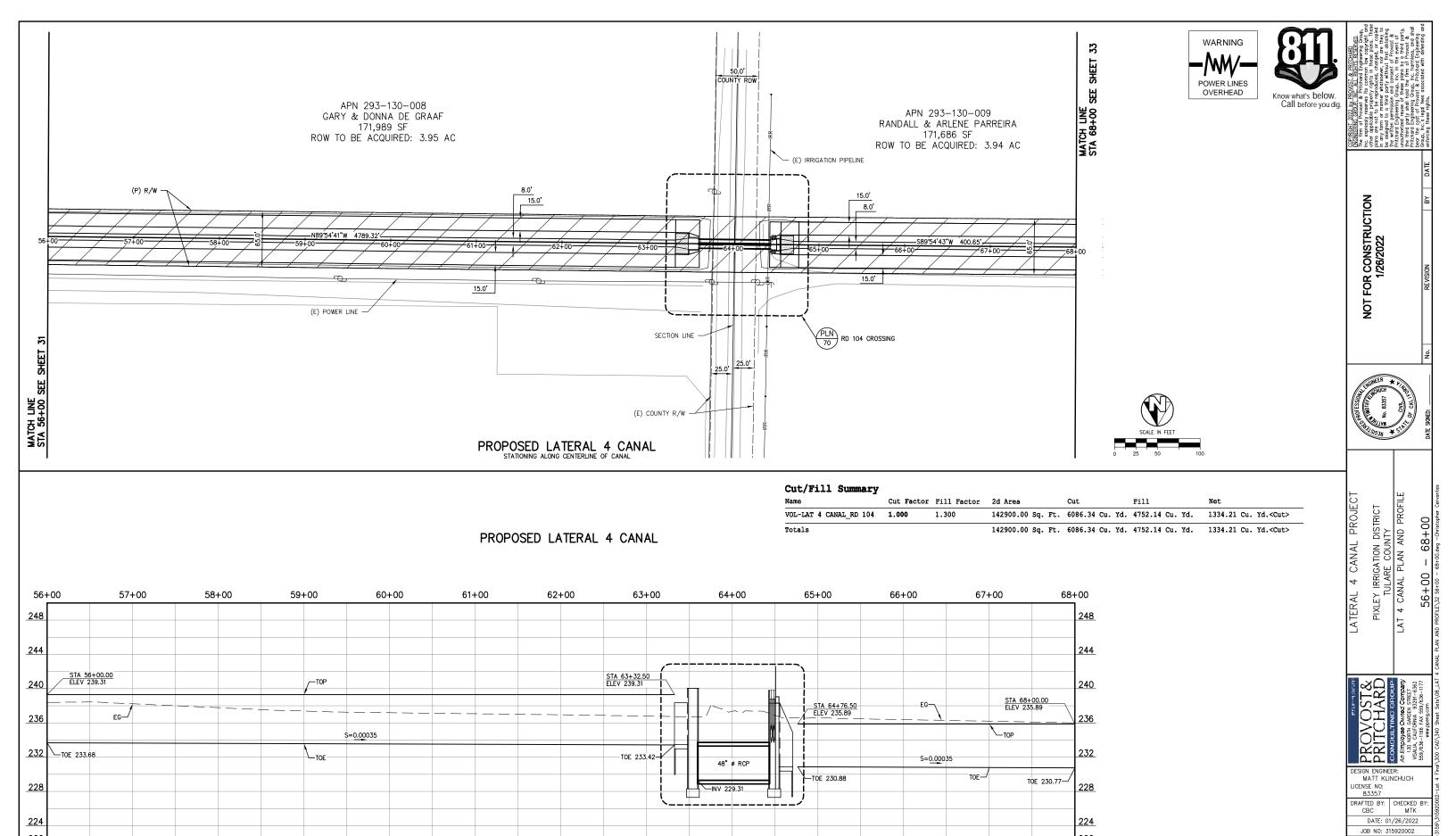
PIXLEY IRRIGATION DISTRICT TULARE COUNTY AT 4 CANAL PLAN AND PROFILE LATERAL 4 CANAL PROJECT DESIGN ENGINEER: MATT KLINCHUCH LICENSE NO: 83357 DRAFTED BY: CHECKED BY: CBC MTK DATE: 01/26/2022 JOB NO: 315920002 PROJECT NO: 315920002 PHASE: DES ORIGINAL SCALE SHOWN IS ONE INCH. ADJUST SCALE FOR REDUCED OR ENLARGED PLANS. SHEET 29 **29** OF **86**







PIXLEY IRRIGATION DISTRICT TULARE COUNTY AT 4 CANAL PLAN AND PROFILE LATERAL 4 CANAL PROJECT DESIGN ENGINEER: MATT KLINCHUCH LICENSE NO: 83357 DRAFTED BY: CHECKED BY: CBC MTK DATE: 01/26/2022 JOB NO: 315920002 PROJECT NO: 315920002 PHASE: DES ORIGINAL SCALE SHOWN IS ONE INCH. ADJUST SCALE FOR REDUCED OR ENLARGED PLANS. SHEET 31 31 OF 86

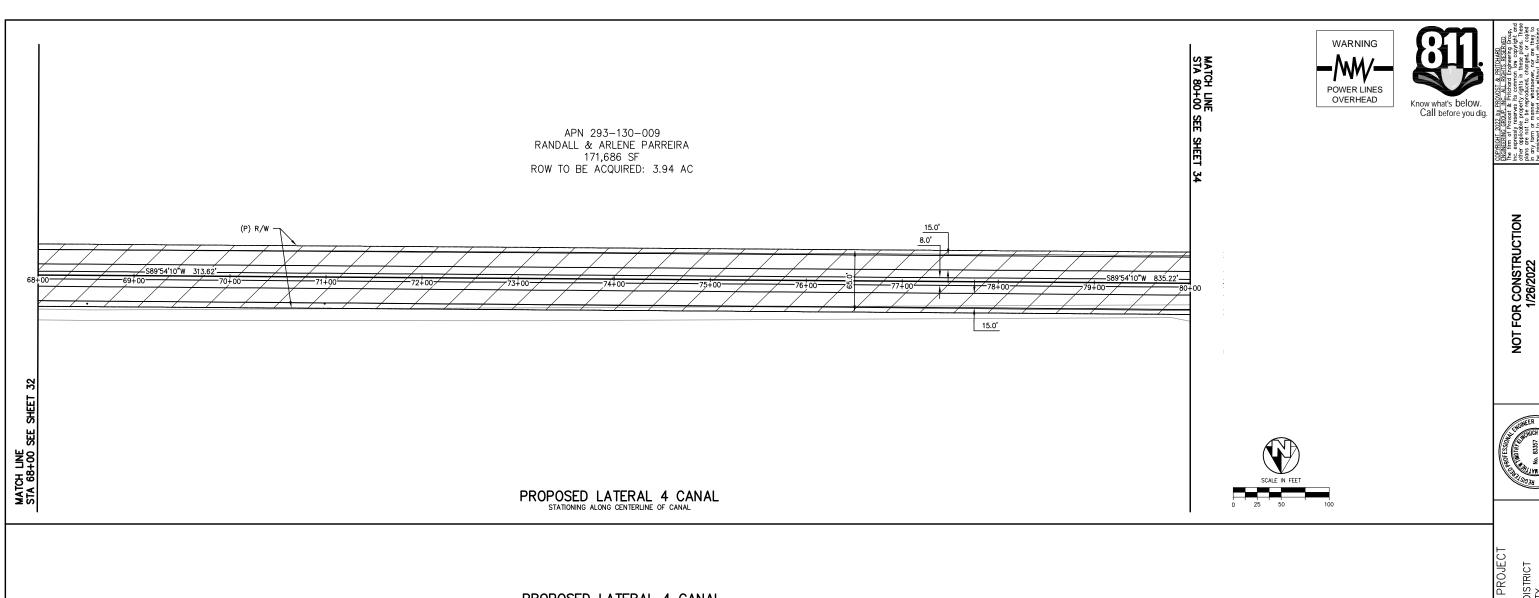


ROJECT NO: 315920002 PHASE: DES

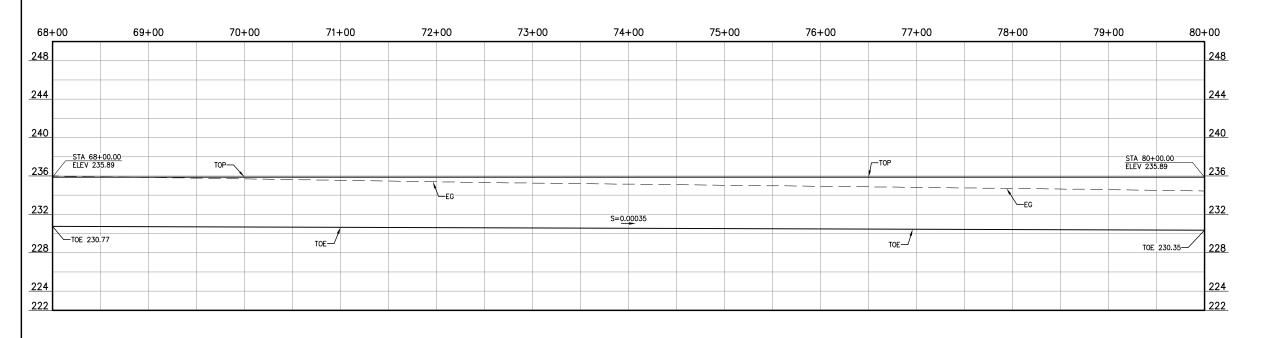
ORIGINAL SCALE SHOWN IS ONE INCH. ADJUST SCALE FOR REDUCED OR ENLARGED PLANS

32 OF 86

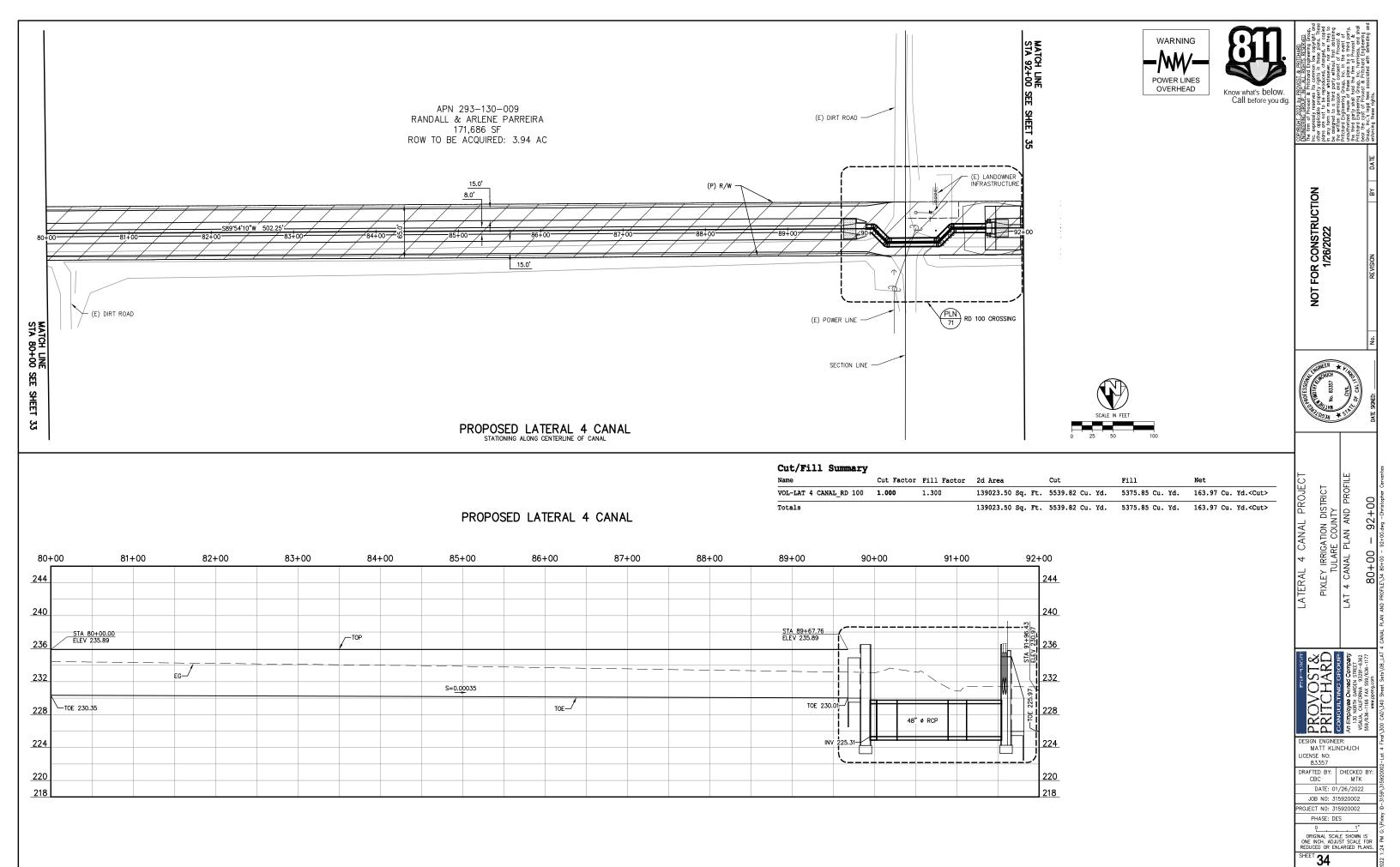
SHEET 32




PROPOSED LATERAL 4 CANAL



PIXLEY IRRIGATION DISTRICT TULARE COUNTY AT 4 CANAL PLAN AND PROFILE LATERAL 4 CANAL PROJECT DESIGN ENGINEER: MATT KLINCHUCH LICENSE NO: 83357 DRAFTED BY: CHECKED BY: CBC MTK DATE: 01/26/2022 JOB NO: 315920002 PROJECT NO: 315920002 PHASE: DES ORIGINAL SCALE SHOWN IS ONE INCH. ADJUST SCALE FOR REDUCED OR ENLARGED PLANS. SHEET 33 **33** OF **86**



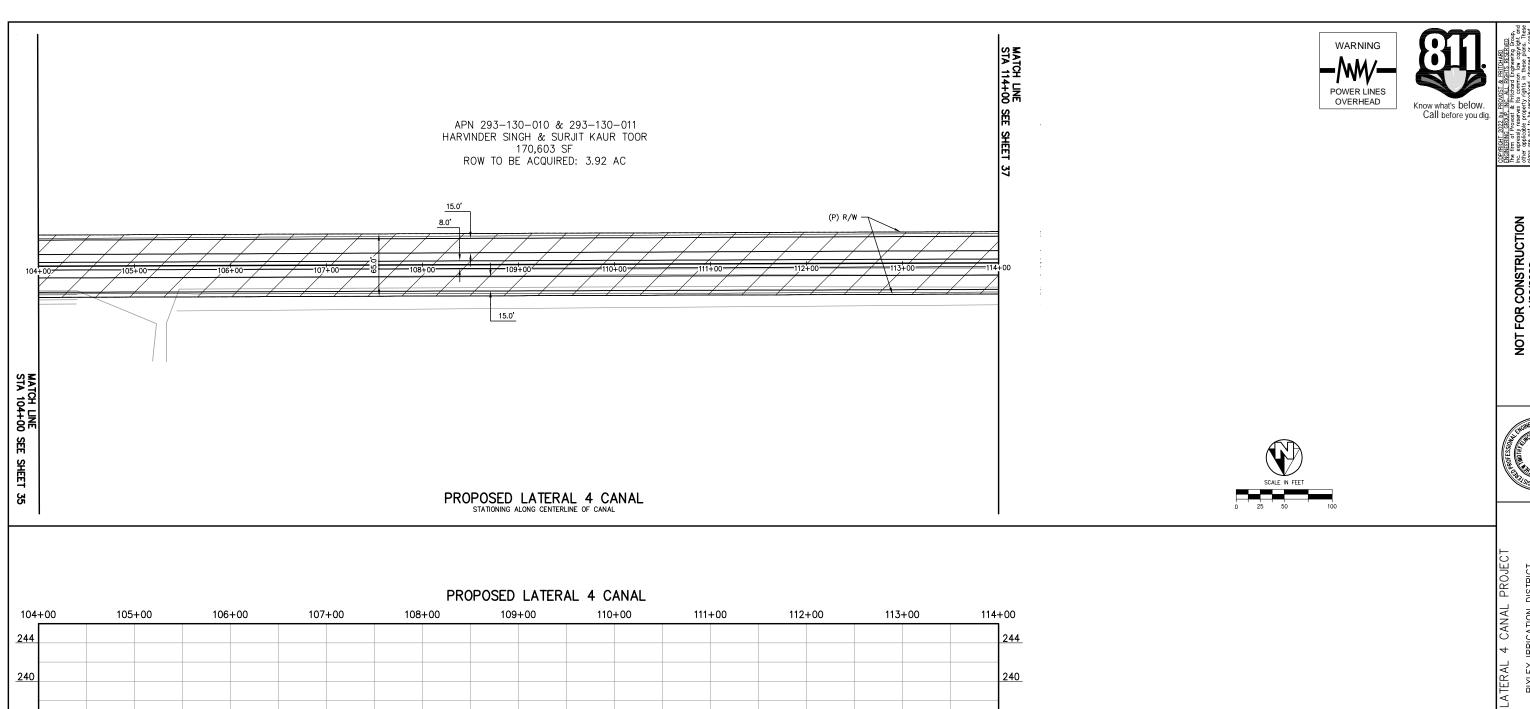


PROJECT NO: 315920002 PHASE: DES

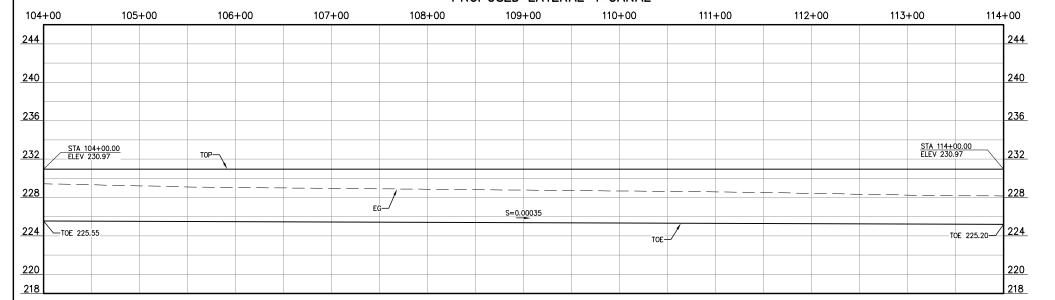
ORIGINAL SCALE SHOWN IS ONE INCH. ADJUST SCALE FOR REDUCED OR ENLARGED PLANS.

35 OF 86

SHEET 35







PIXLEY IRRIGATION DISTRICT TULARE COUNTY AT 4 CANAL PLAN AND PROFILI

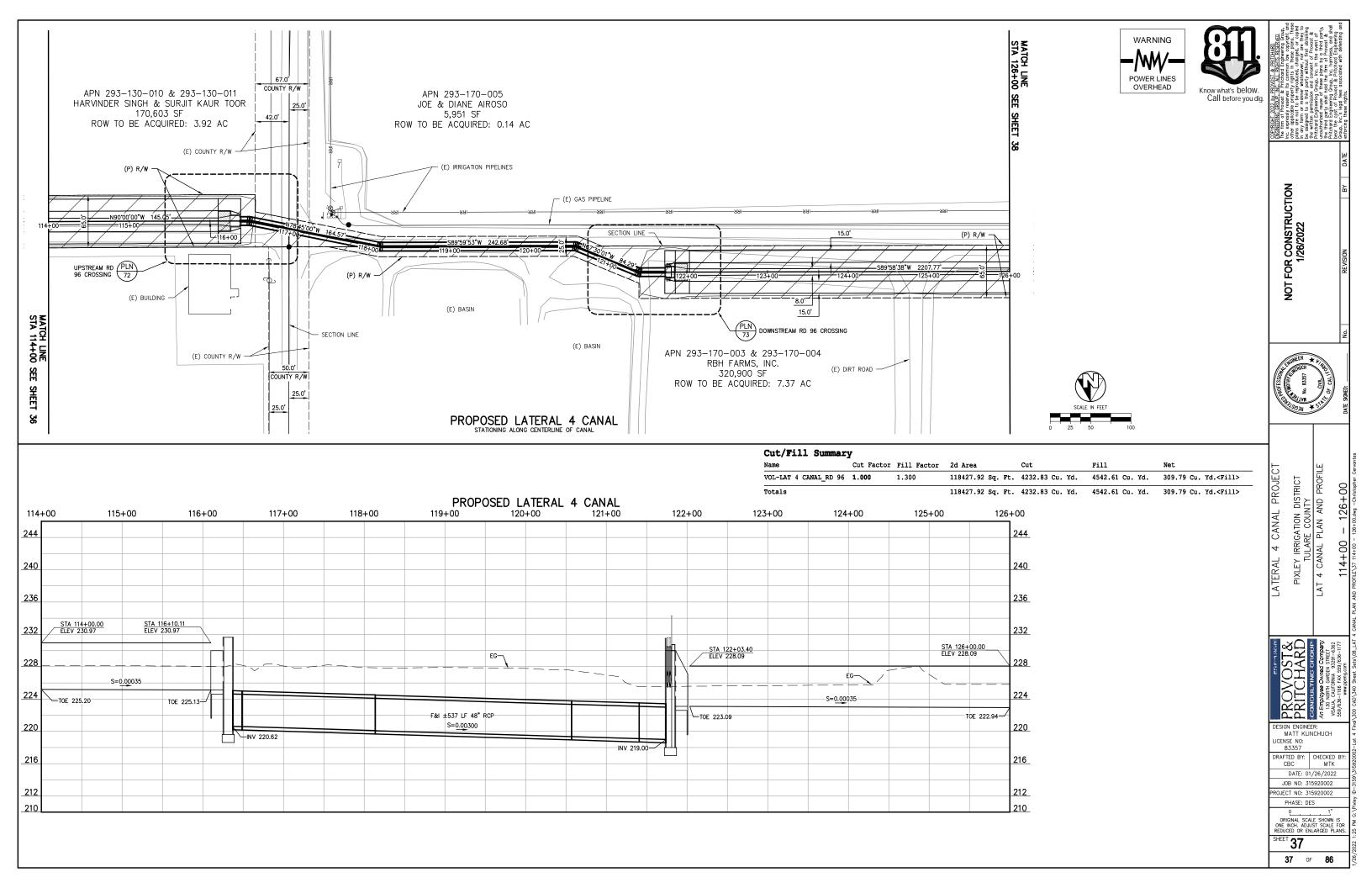
DESIGN ENGINEER: MATT KLINCHUCH LICENSE NO: 83357


DRAFTED BY: CHECKED BY: CBC MTK DATE: 01/26/2022

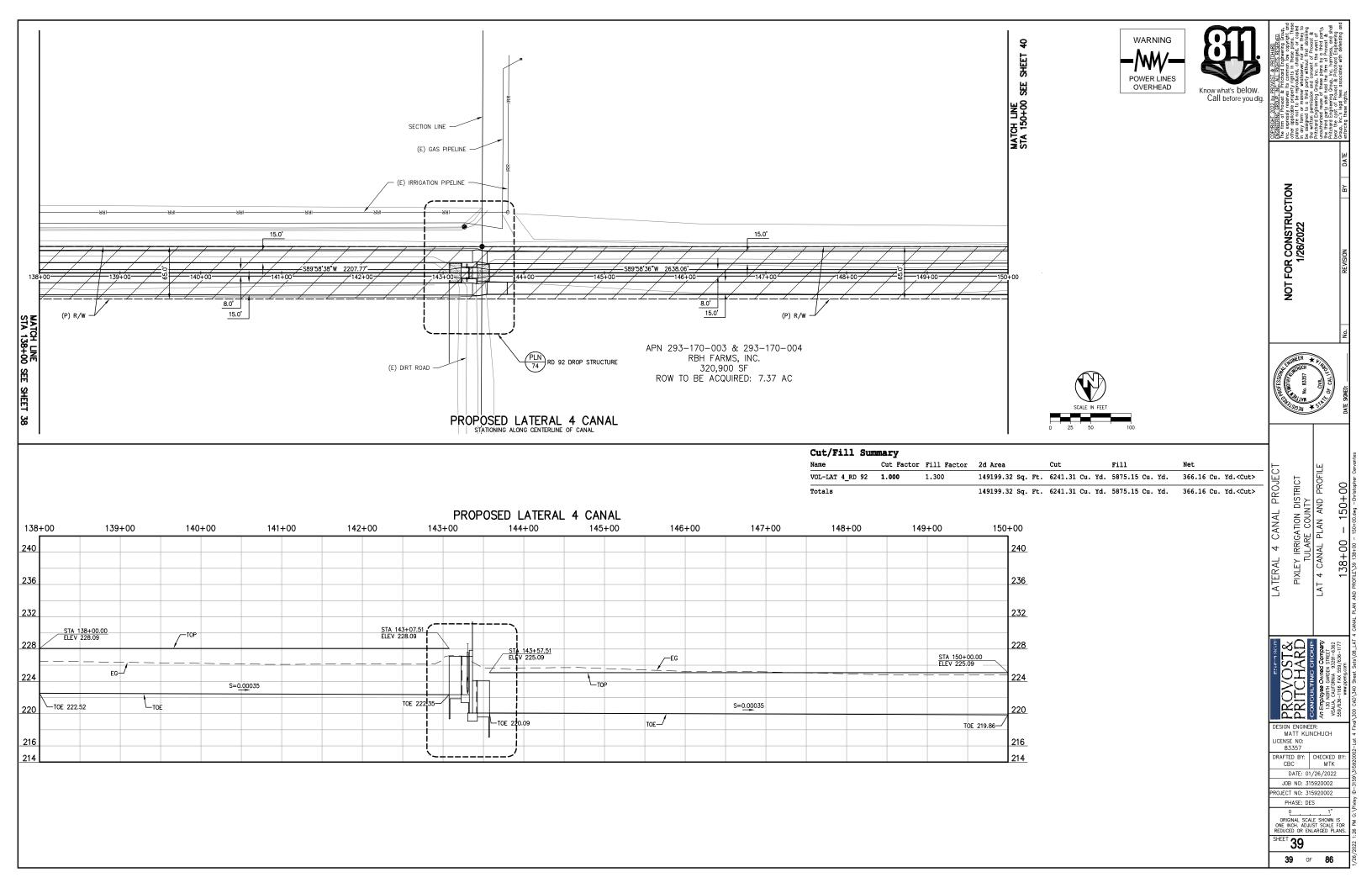
JOB NO: 315920002 PROJECT NO: 315920002 PHASE: DES

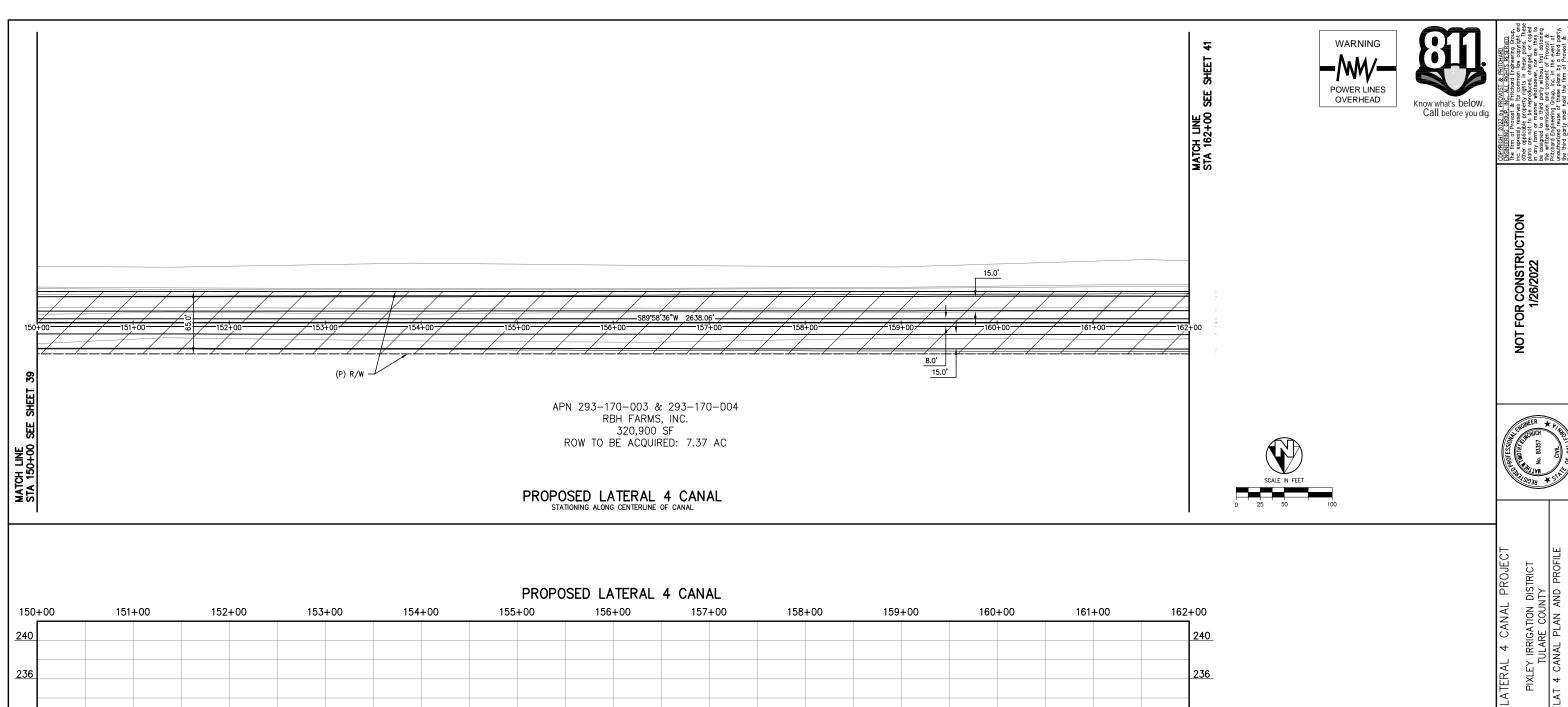
ORIGINAL SCALE SHOWN IS ONE INCH. ADJUST SCALE FOR REDUCED OR ENLARGED PLANS.

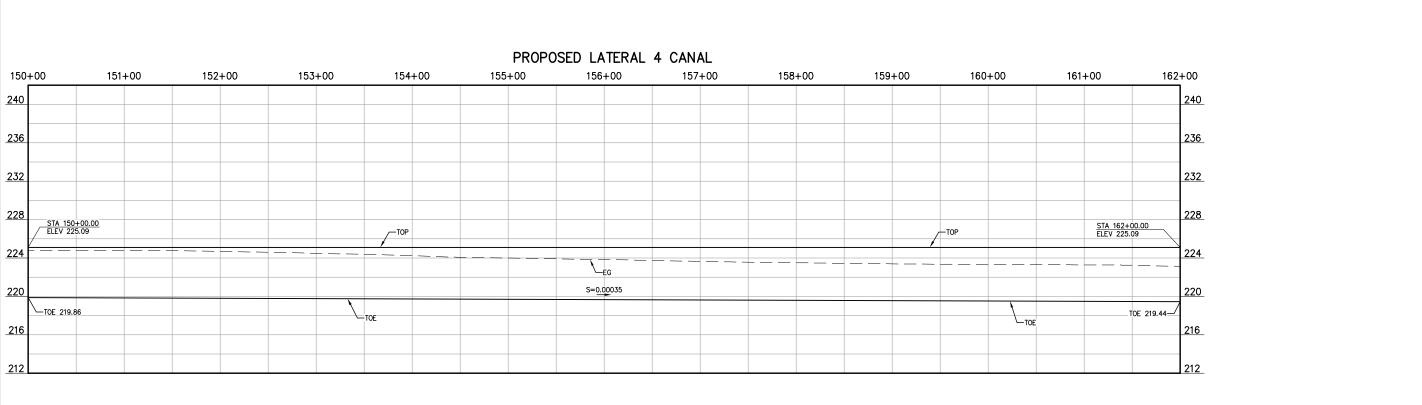
SHEET 36 36 OF 86











DESIGN ENGINEER: MATT KLINCHUCH LICENSE NO: 83357

DRAFTED BY: CHECKED BY:
CBC MTK

DATE: 01/26/2022

JOB NO: 315920002

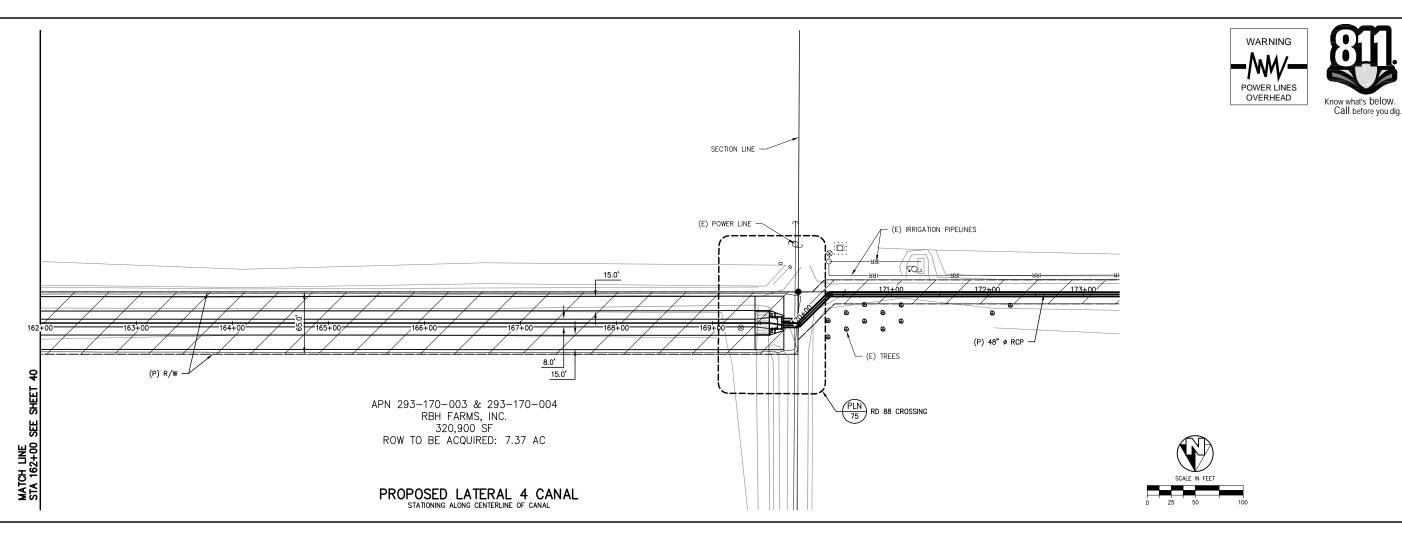
PROJECT NO: 315920002

PHASE: DES

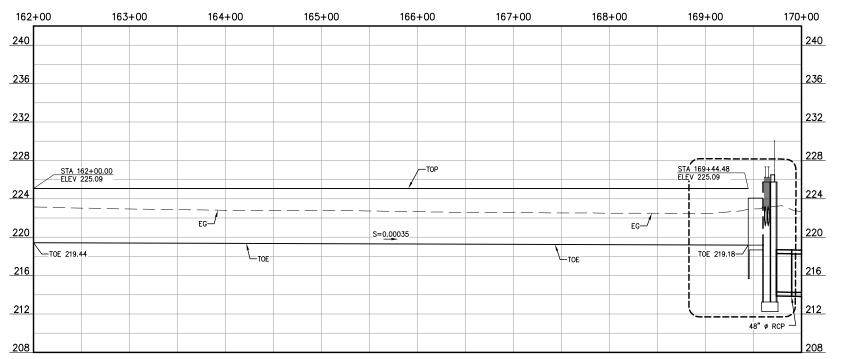
ORIGINAL SCALE SHOWN IS ONE INCH. ADJUST SCALE FOR REDUCED OR ENLARGED PLANS

40 OF **86**

SHEET 40



PROPOSED LATERAL 4 CANAL



NOT FOR CONSTRUCTION 1/26/2022



PIXLEY IRRIGATION DISTRICT TULARE COUNTY AT 4 CANAL PLAN AND PROFILI

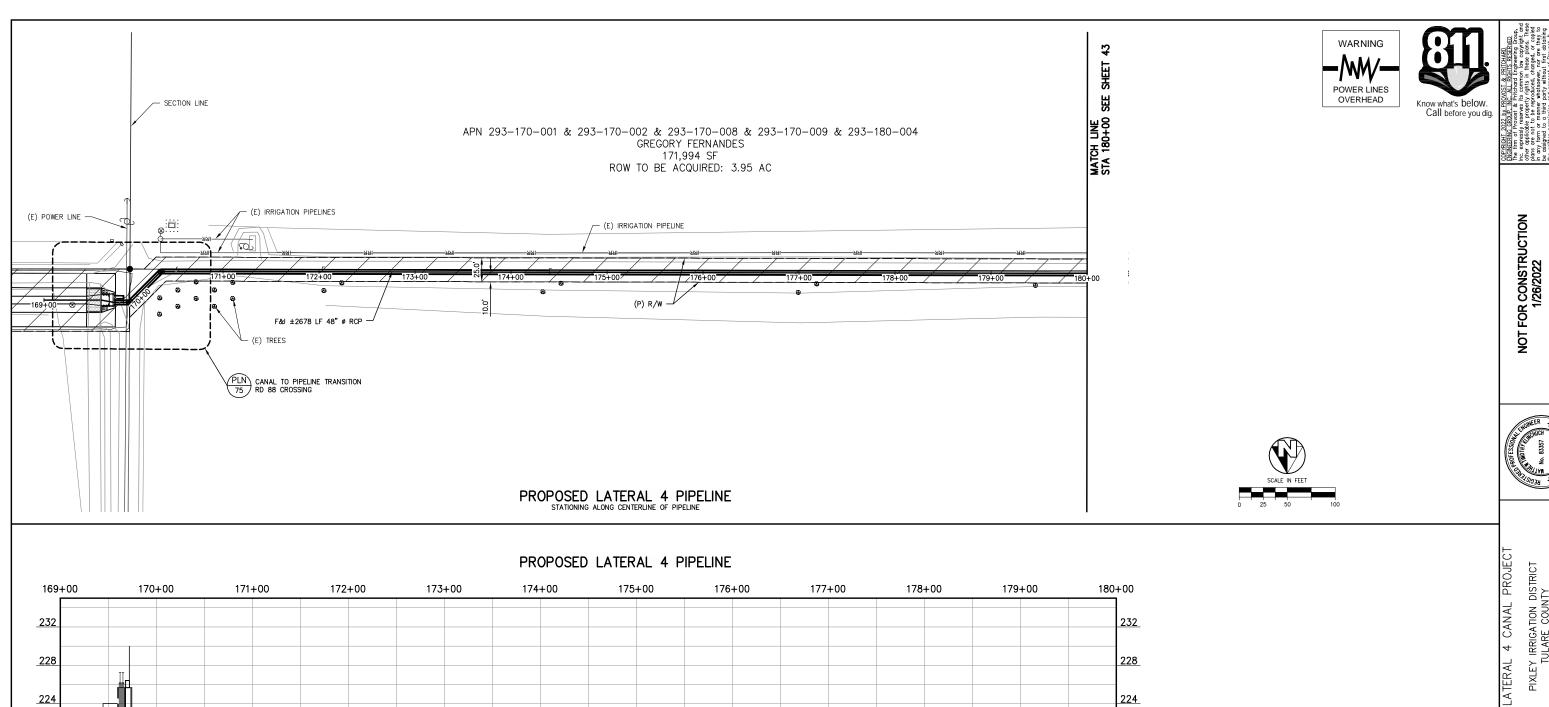
LATERAL 4 CANAL PROJECT

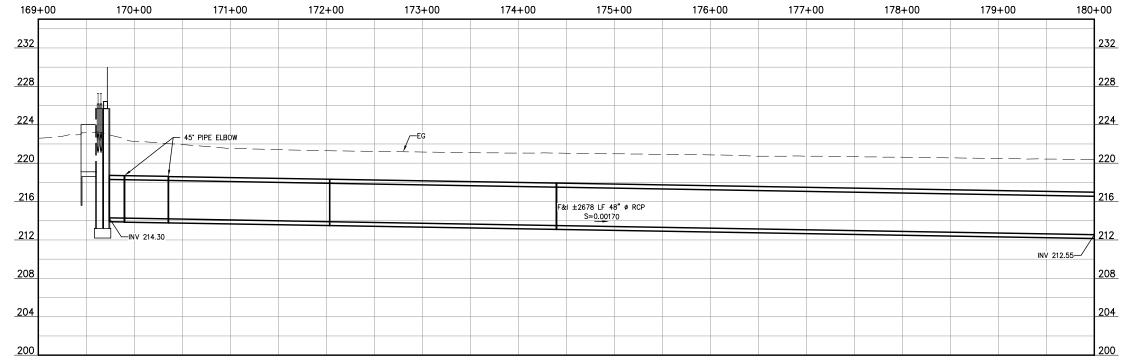
DESIGN ENGINEER: MATT KLINCHUCH LICENSE NO: 83357 DRAFTED BY: CHECKED BY: CBC MTK DATE: 01/26/2022

JOB NO: 315920002 ROJECT NO: 315920002

PHASE: DES ORIGINAL SCALE SHOWN IS ONE INCH. ADJUST SCALE FOR REDUCED OR ENLARGED PLANS

SHEET 41





PIXLEY IRRIGATION DISTRICT TULARE COUNTY AT 4 PIPELINE PLAN AND PROFII

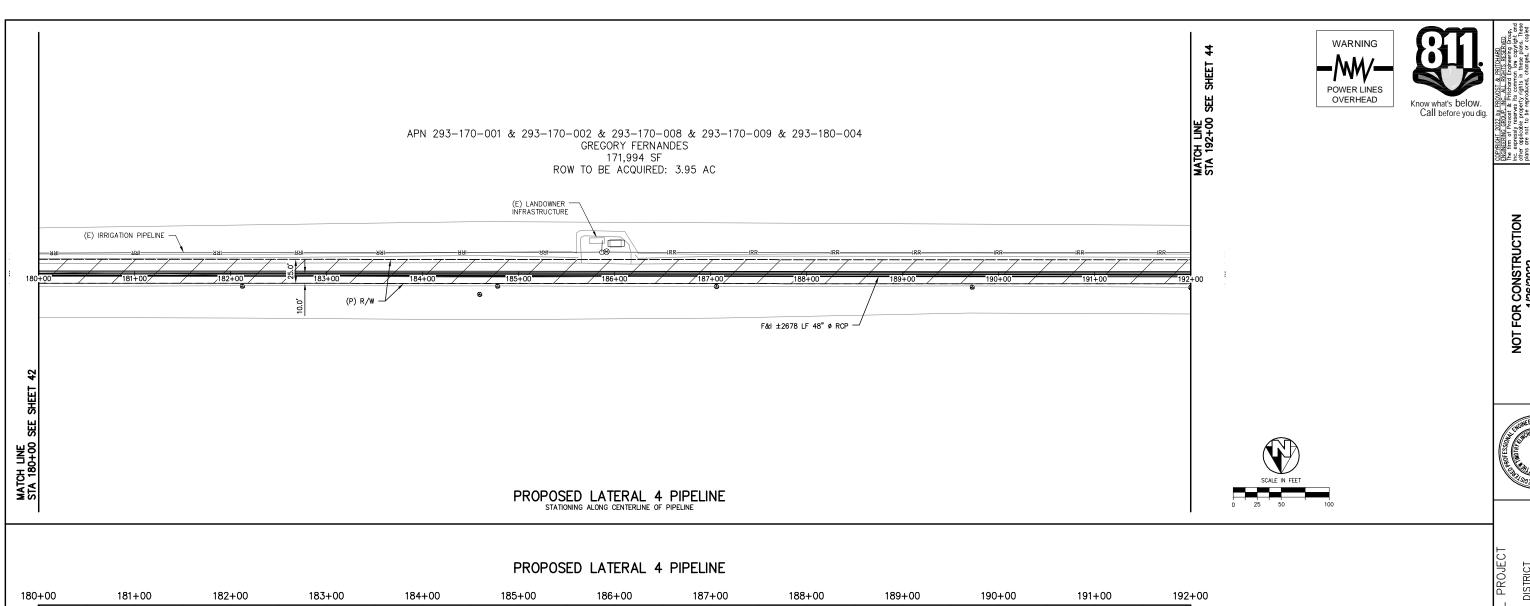
DESIGN ENGINEER: MATT KLINCHUCH LICENSE NO: 83357

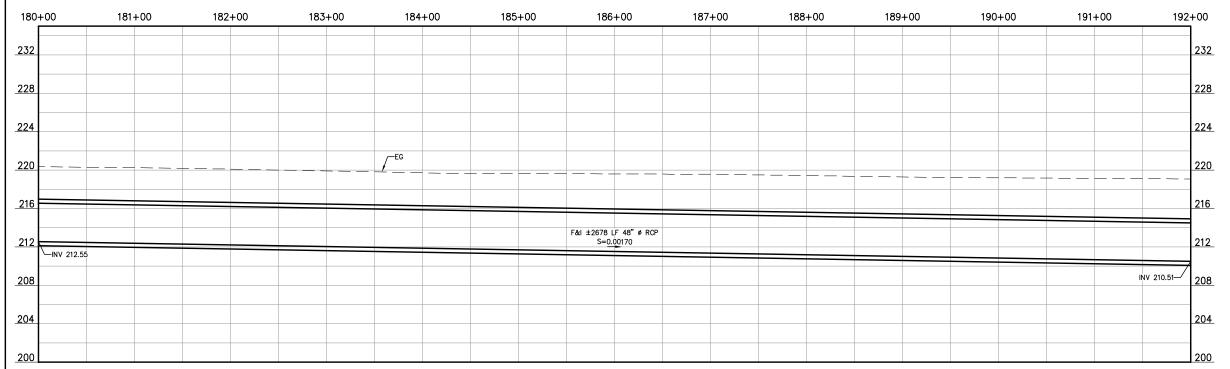
DRAFTED BY: CHECKED BY: CBC MTK DATE: 01/26/2022

JOB NO: 315920002

ROJECT NO: 315920002 PHASE: DES

ORIGINAL SCALE SHOWN IS ONE INCH. ADJUST SCALE FOR REDUCED OR ENLARGED PLANS SHEET 42





NOT FOR CONSTRUCTION 1/26/2022 LATERAL 4 CANAL PROJECT

PIXLEY IRRIGATION DISTRICT TULARE COUNTY AT 4 PIPELINE PLAN AND PROFII

DESIGN ENGINEER: MATT KLINCHUCH LICENSE NO: 83357

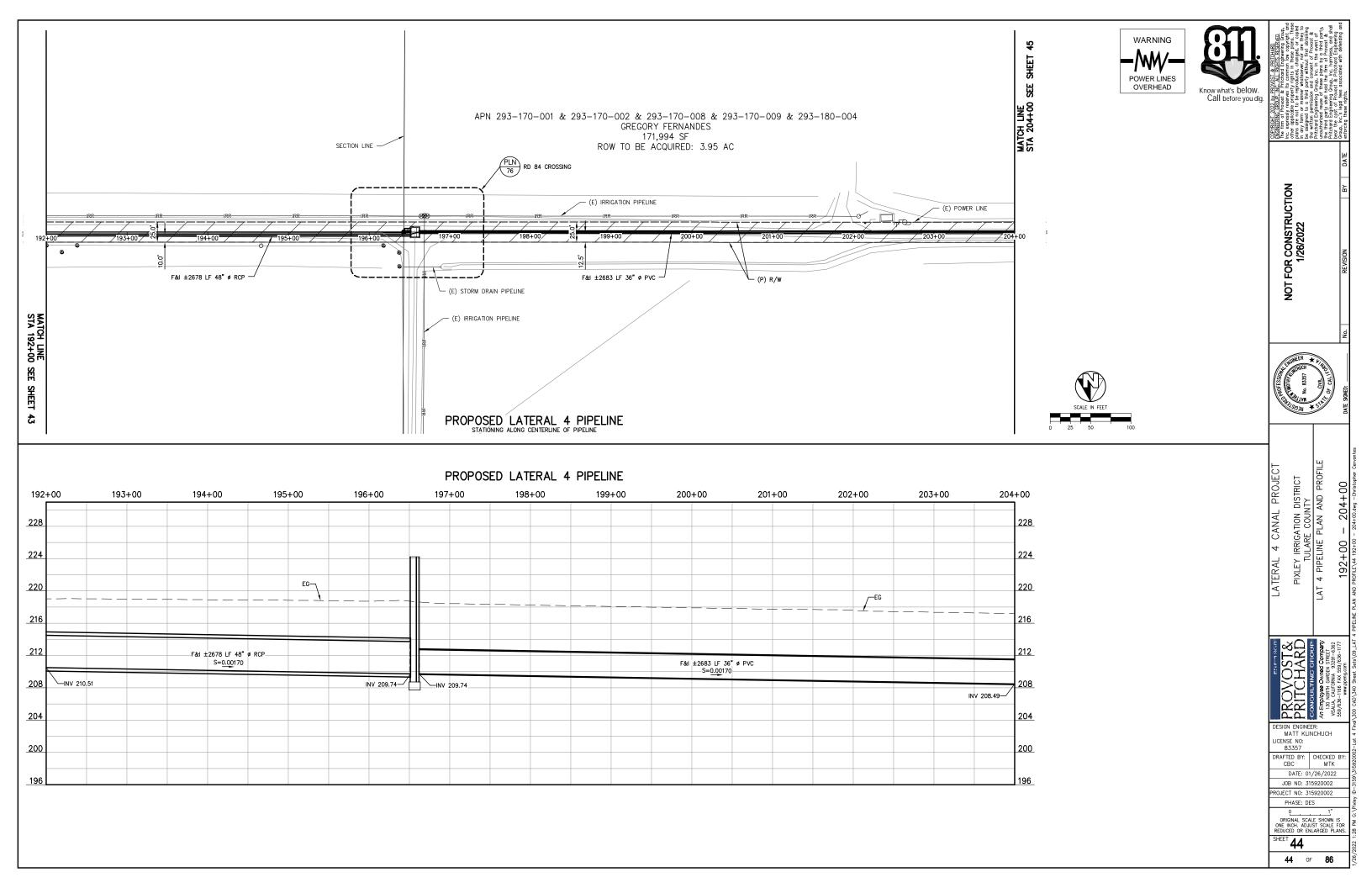
DRAFTED BY: CHECKED BY: CBC MTK DATE: 01/26/2022

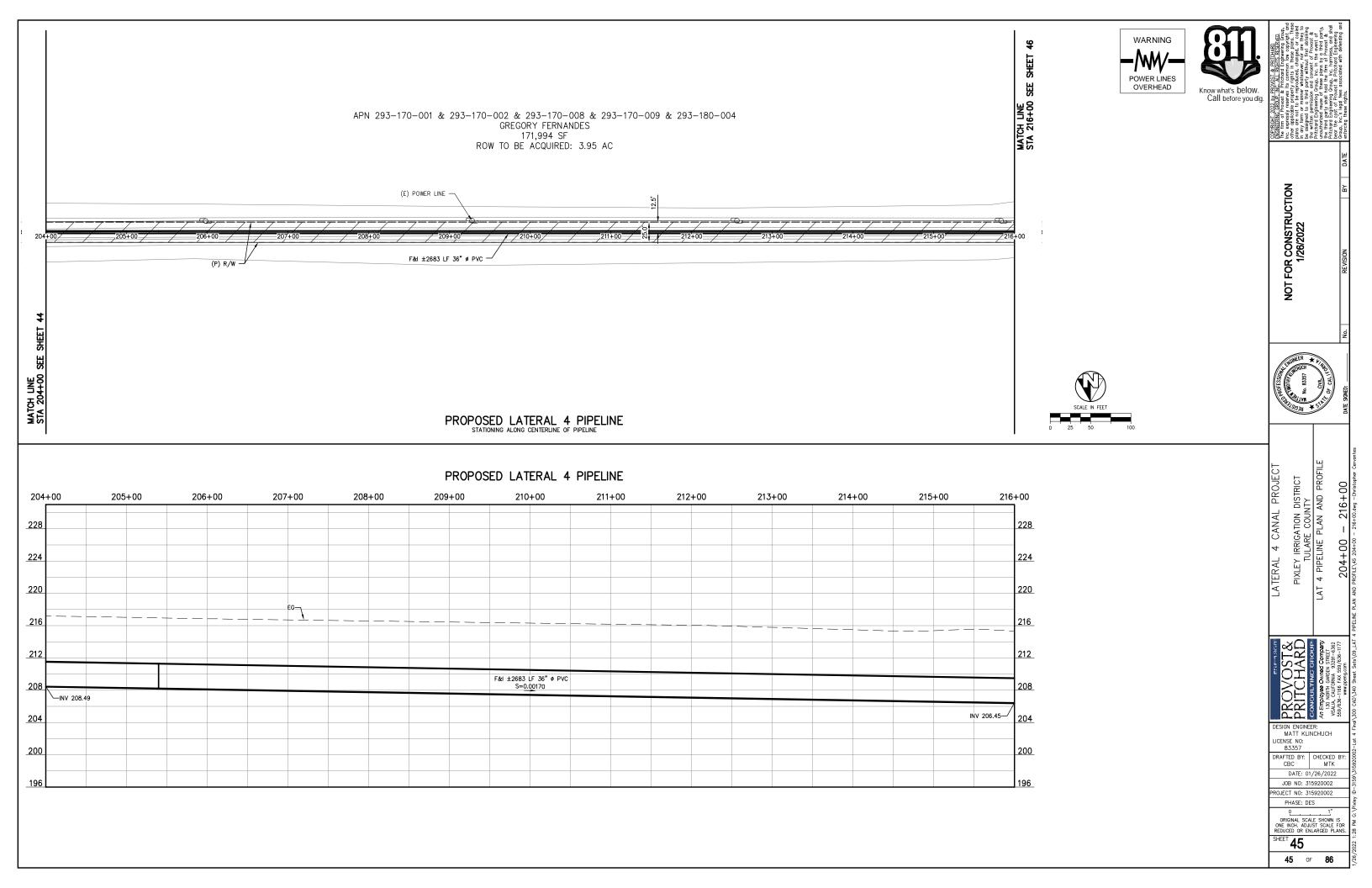
JOB NO: 315920002

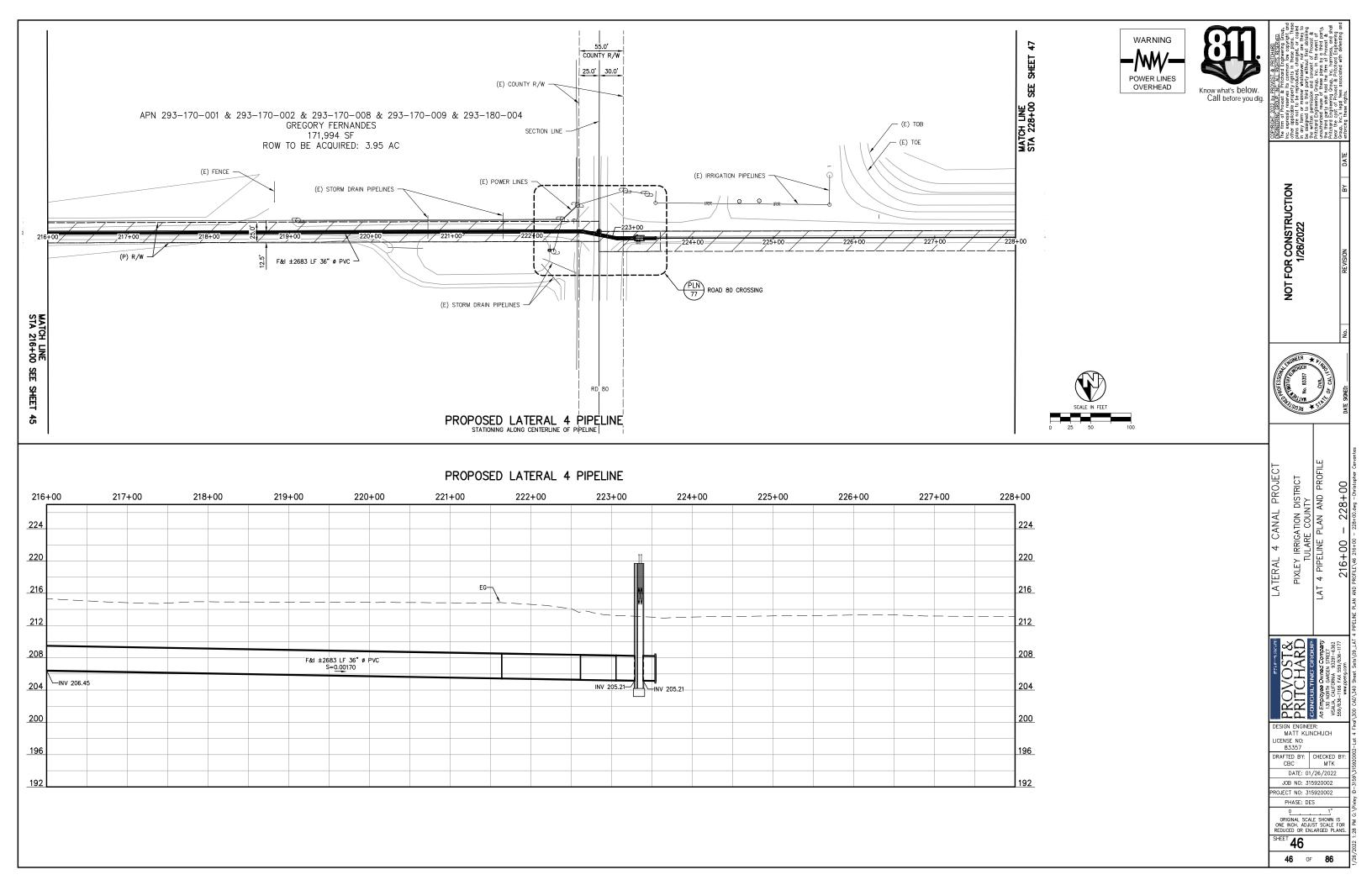
ROJECT NO: 315920002 PHASE: DES

ORIGINAL SCALE SHOWN IS ONE INCH. ADJUST SCALE FOR REDUCED OR ENLARGED PLANS

SHEET 43



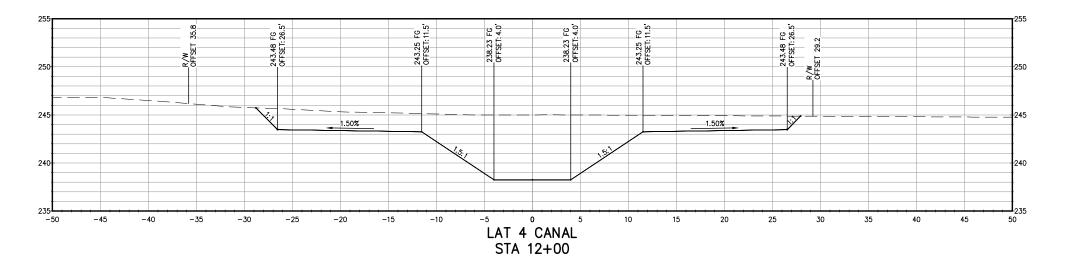


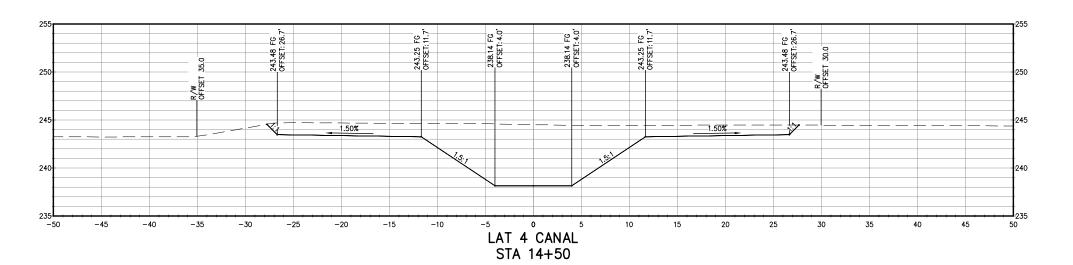


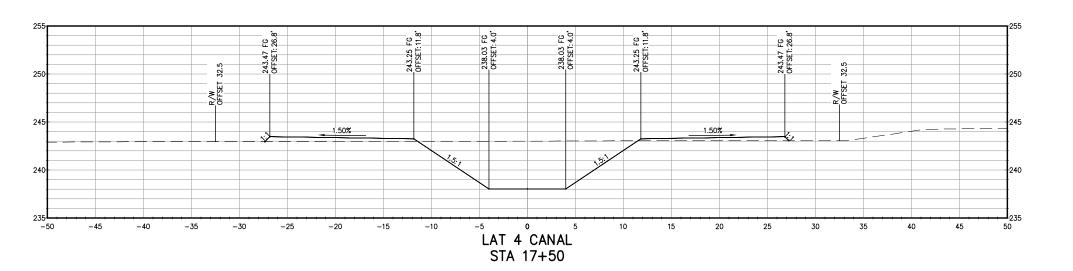














LATERAL 4 CANAL PROJECT

PIXLEY IRRIGATION DISTRICT
TULARE COUNTY
LAT 4 SECTIONS

| CONSTITUTO | An Employee Owned | 130 NORTH GARDEN VISALIA, CALIFORNIA 9 | 559/636-1166 FAX 559 | WWW.DDeng.CO | |
|--|-------------------|---|---|--|--|
| SIGN ENGINEER: MATT KLINCHUCH ENSE NO: | | | | | |
| | E CONSULTIE | :: An Employee O | :: An Employee C 130 NORTH G VISALIA, CALIFOR | An Employee C 130 NORTH G VISAUA, CAUFOF 559/636–1166 F | |

LICENSE NO: 83357

DRAFTED BY: CHECKED BY: CBC MTK

DATE: 01/26/2022

JOB NO: 315920002 ROJECT NO: 315920002

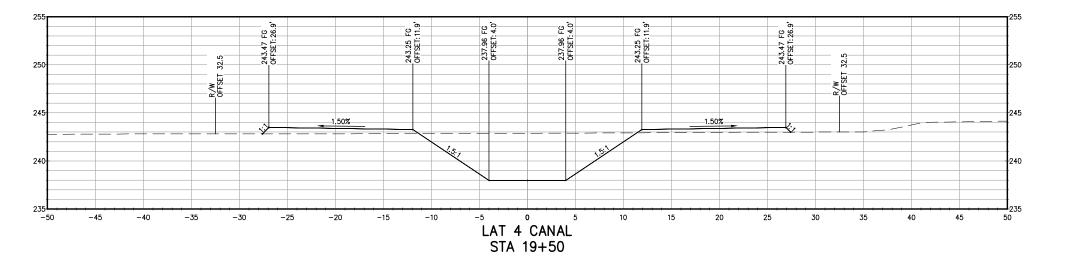
PHASE: DES

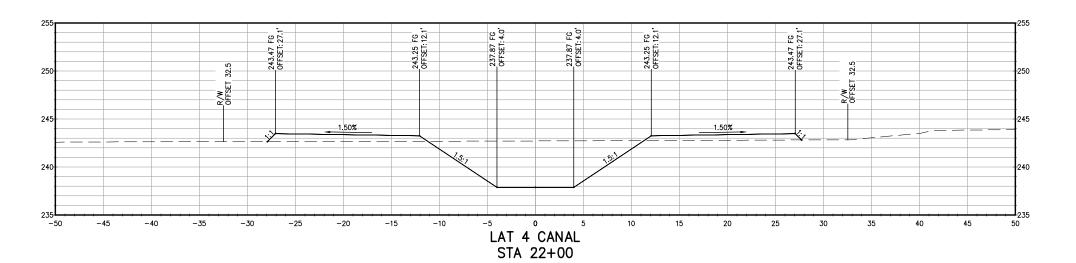
SHEET 47 **47** OF **86**

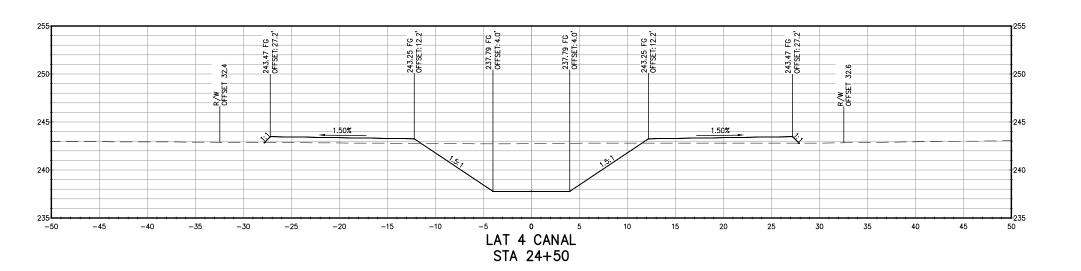














> PIXLEY IRRIGATION DISTRICT TULARE COUNTY LAT 4 SECTIONS

LATERAL 4 CANAL PROJECT

ROVOST&
RITCHARD
ONSULTING GROUP
EMPIORA BOTH RIGHTS
130 (MITCHAR)
130 (MITCHAR)
130 (MITCHAR)
132 (MITCHAR)
132 (MITCHAR)
132 (MITCHAR)
133 (MITCHAR)
133 (MITCHAR)
133 (MITCHAR)

| VOda V | PRITC | CONSULT | An Employee (| VICALIA CALIEDI |
|-----------|-------------------|---------|---------------|-----------------|
| | N ENGII IATT K | | | ЭН |
| LICEN | SE NO: | | | |

MATT KLINCHUCH
LICENSE NO:
83357

DRAFTED BY: CHECKED BY:
CBC MTK

DATE: 01/26/2022

JOB NO: 315920002 PROJECT NO: 315920002

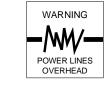
PROJECT NO: 315920002

PHASE: DES

0 1"

REDUCED OR ENLARGED

48 of 86













PIXLEY IRRIGATION DISTRICT TULARE COUNTY LAT 4 SECTIONS

LATERAL 4 CANAL PROJECT

DESIGN ENGINEER: MATT KLINCHUCH LICENSE NO: 83357

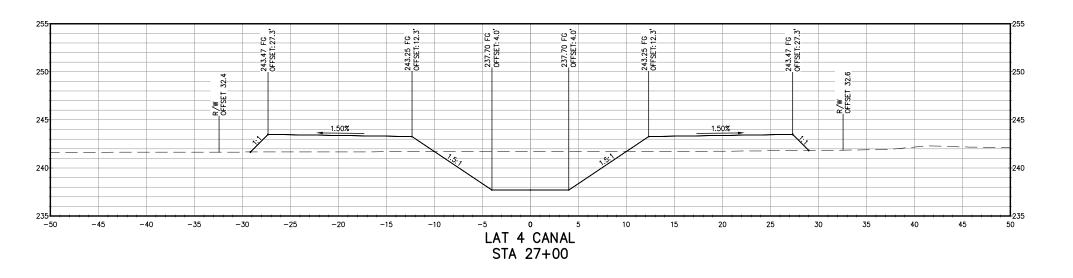
DRAFTED BY: CHECKED BY: MTK

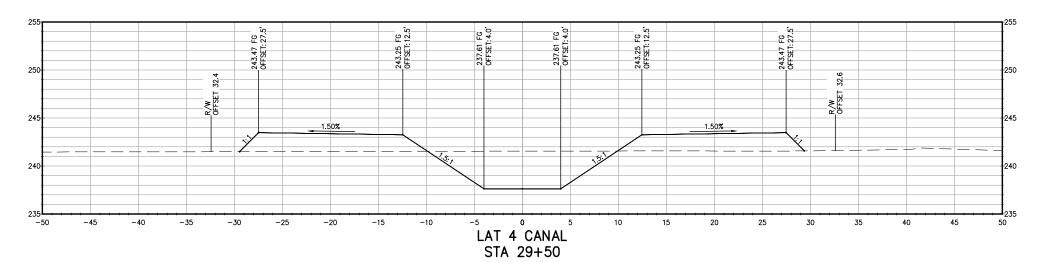
DATE: 01/26/2022

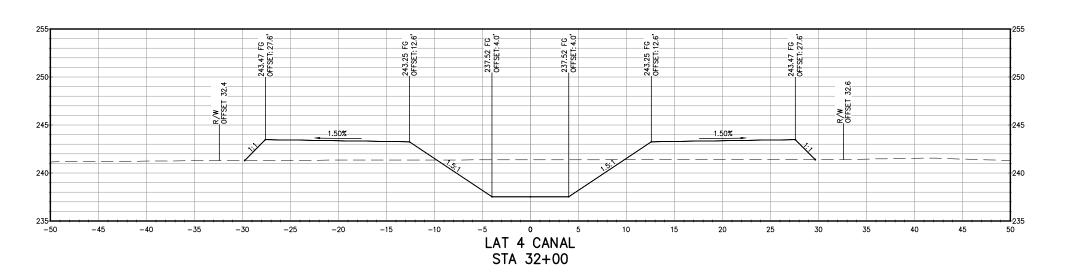
JOB NO: 315920002 ROJECT NO: 315920002

PHASE: DES

SHEET 49 **49** OF **86**



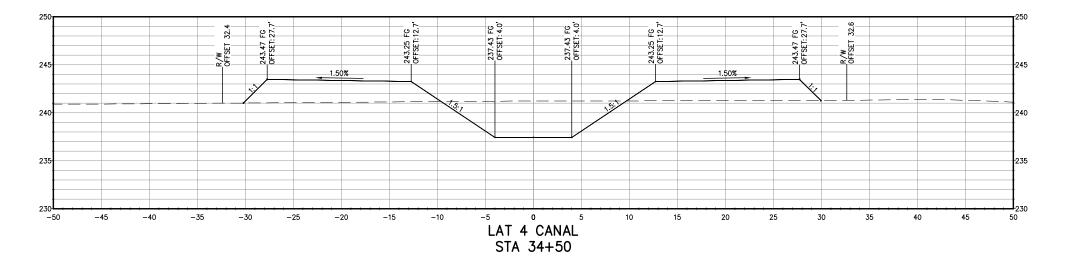


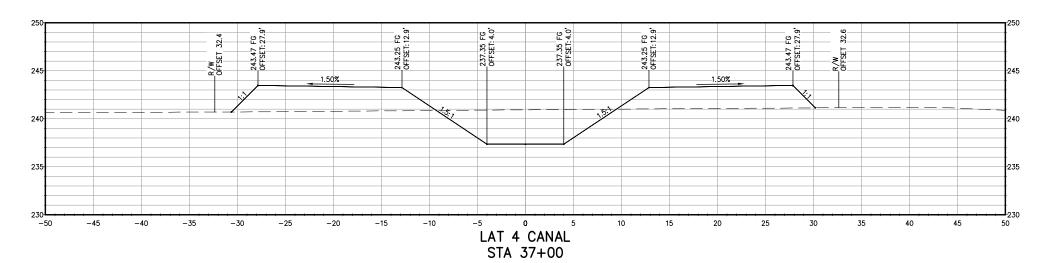


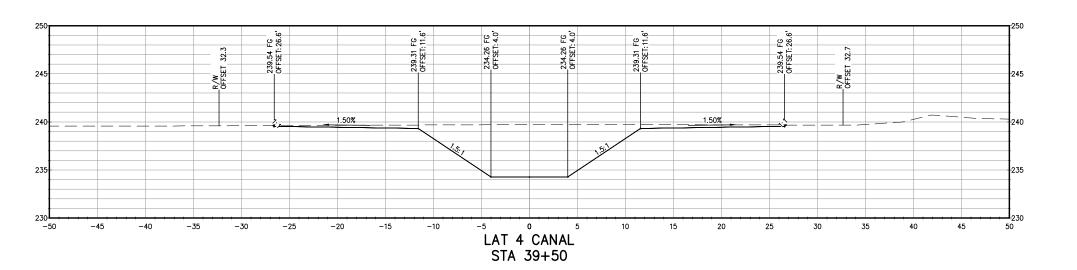














PIXLEY IRRIGATION DISTRICT TULARE COUNTY LAT 4 SECTIONS

34+50 -

LATERAL 4 CANAL PROJECT

| PROVOST& PRITCHARD | CONSULTING GROUP | An Employee Owned Company 130 NORTH GARDEN STREET |
|-----------------------|------------------|--|
| | | |

| ᡗ᠘ᢆᢆᢄ | 5 |
|-----------------|---|
| ESIGN ENGINEER: | |
| MATT KLINCHUCH | + |
| CENSE NO: | |
| 83357 | |

DRAFTED BY: CHECKED BY: MTK

DATE: 01/26/2022

JOB NO: 315920002 ROJECT NO: 315920002

PHASE: DES

SHEET **50**













PIXLEY IRRIGATION DISTRICT
TULARE COUNTY
LAT 4 SECTIONS 42+00

LATERAL 4 CANAL PROJECT

DESIGN ENGINEER: MATT KLINCHUCH LICENSE NO: 83357

DRAFTED BY: CHECKED BY: MTK

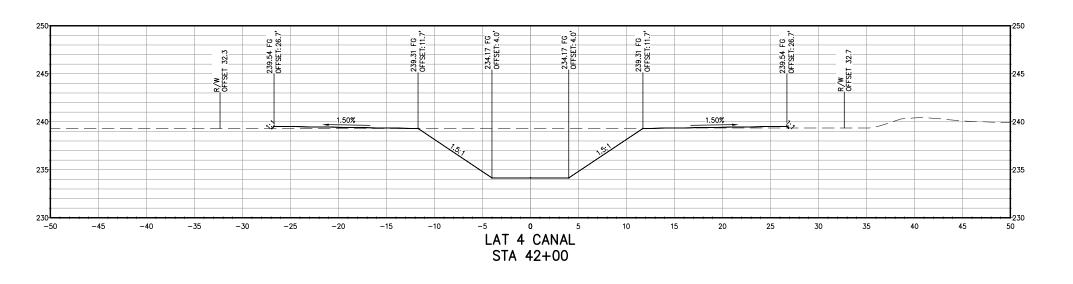
DATE: 01/26/2022

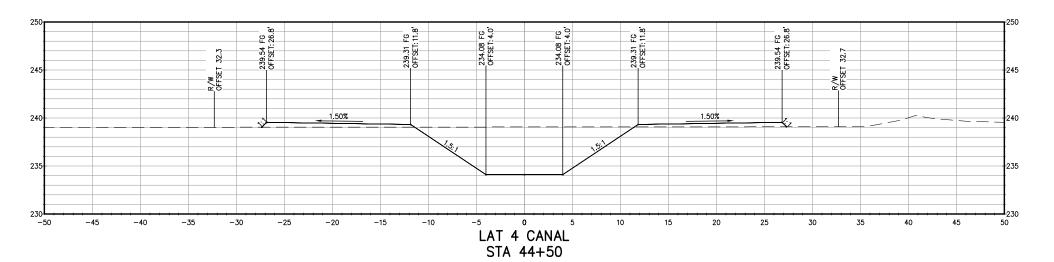
JOB NO: 315920002

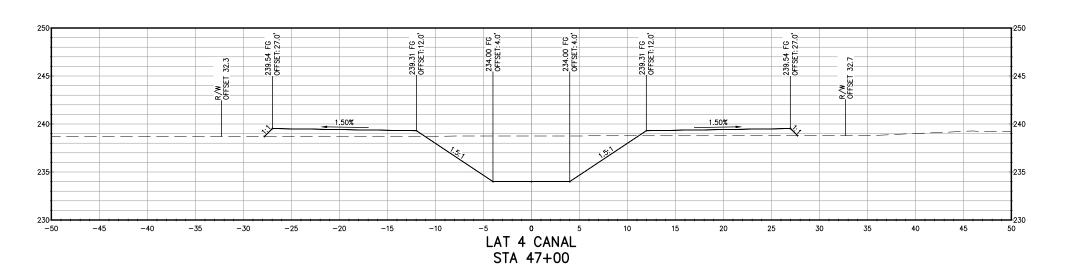
ROJECT NO: 315920002

PHASE: DES

SHEET 51



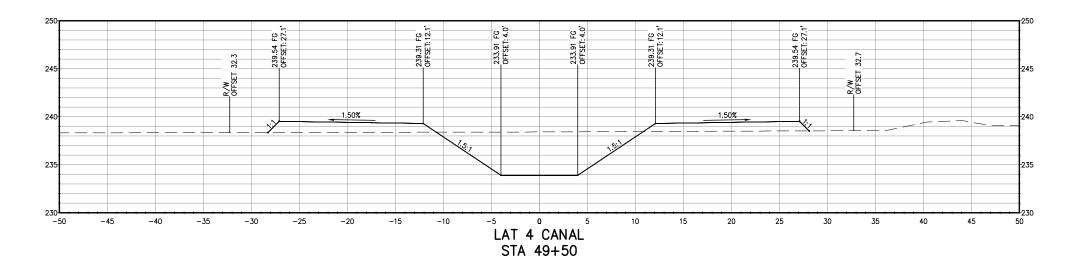


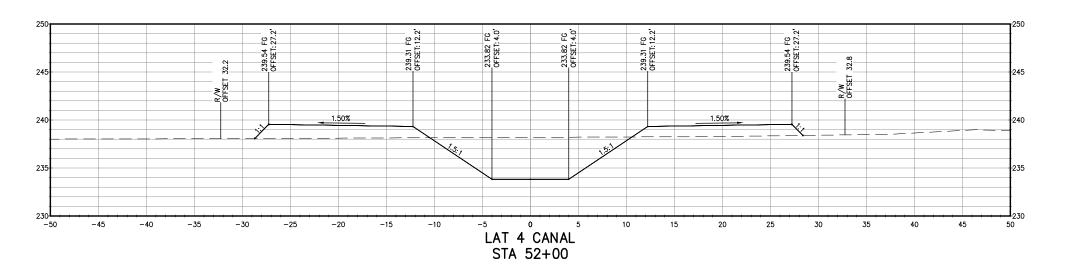


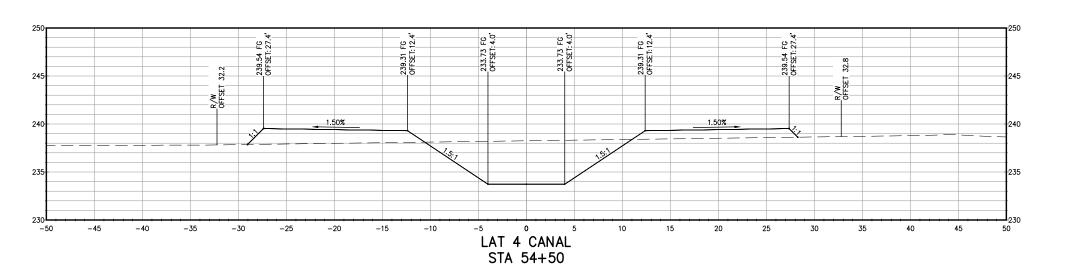














PIXLEY IRRIGATION DISTRICT TULARE COUNTY LAT 4 SECTIONS

LATERAL 4 CANAL PROJECT

DESIGN ENGINEER: MATT KLINCHUCH LICENSE NO: 83357


DRAFTED BY: CHECKED BY: MTK

DATE: 01/26/2022 JOB NO: 315920002

ROJECT NO: 315920002

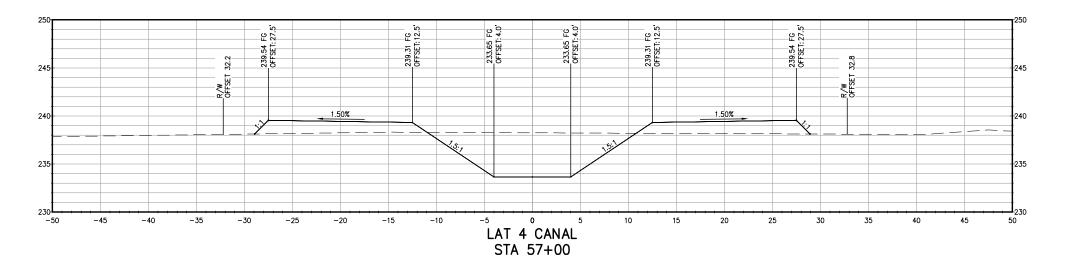
PHASE: DES

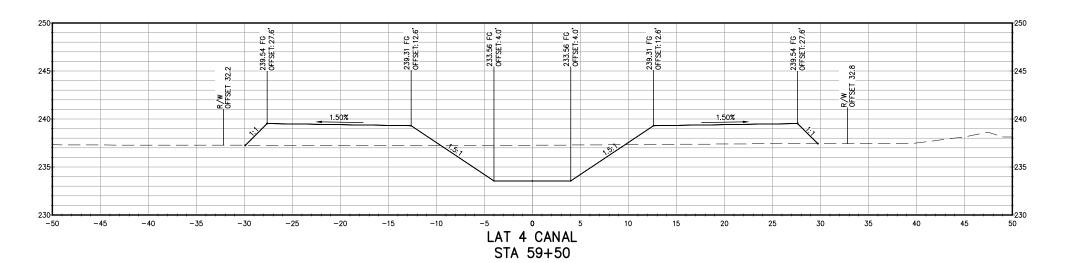
SHEET 52

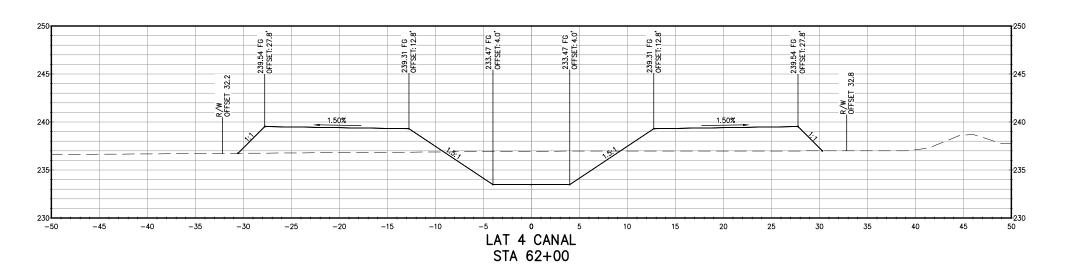














PIXLEY IRRIGATION DISTRICT TULARE COUNTY LAT 4 SECTIONS 57+00 -

LATERAL 4 CANAL PROJECT

DESIGN ENGINEER: MATT KLINCHUCH LICENSE NO: 83357

DRAFTED BY: CHECKED BY: MTK

DATE: 01/26/2022

JOB NO: 315920002

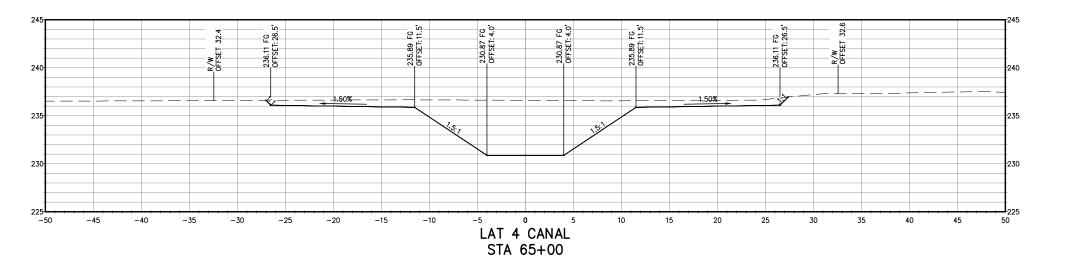
ROJECT NO: 315920002 PHASE: DES

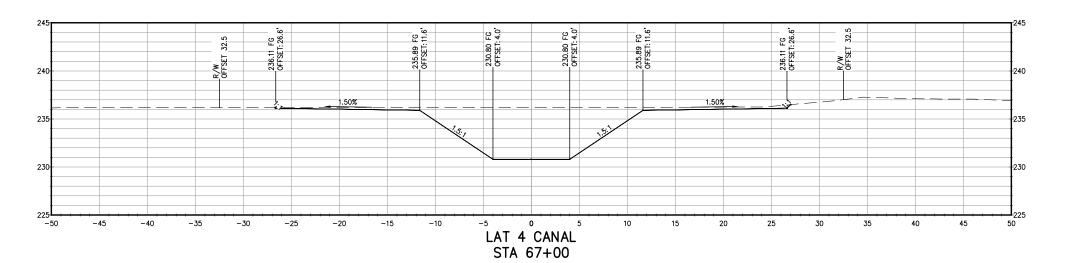
SHEET 53 **53** OF **86**

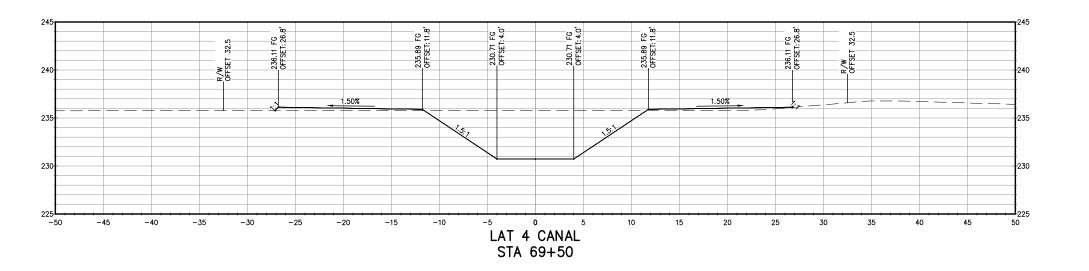














69+50

PIXLEY IRRIGATION DISTRICT TULARE COUNTY LAT 4 SECTIONS - 00+59

LATERAL 4 CANAL PROJECT

DESIGN ENGINEER: MATT KLINCHUCH LICENSE NO: 83357

DRAFTED BY: CHECKED BY: MTK

DATE: 01/26/2022

JOB NO: 315920002

ROJECT NO: 315920002 PHASE: DES

SHEET 54















PIXLEY IRRIGATION DISTRICT
TULARE COUNTY
LAT 4 SECTIONS

LATERAL 4 CANAL PROJECT



DESIGN ENGINEER: MATT KLINCHUCH LICENSE NO: 83357

DRAFTED BY: CHECKED BY: MTK

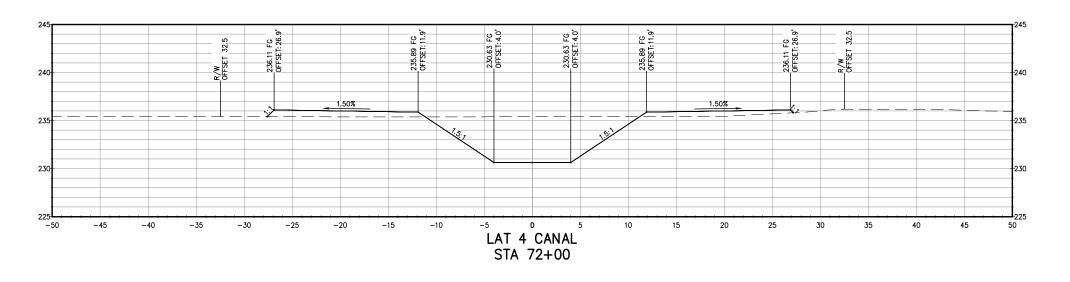
DATE: 01/26/2022

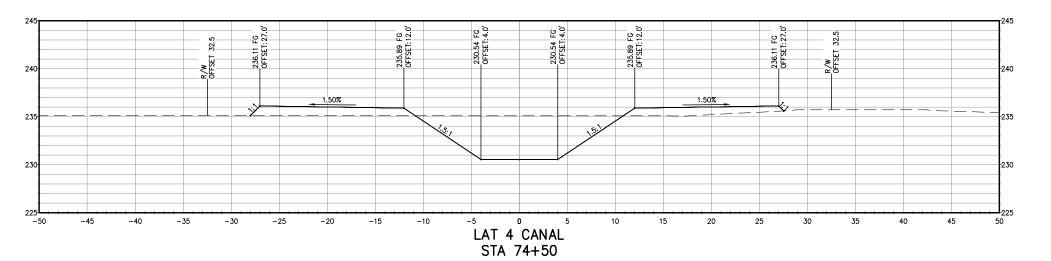
JOB NO: 315920002

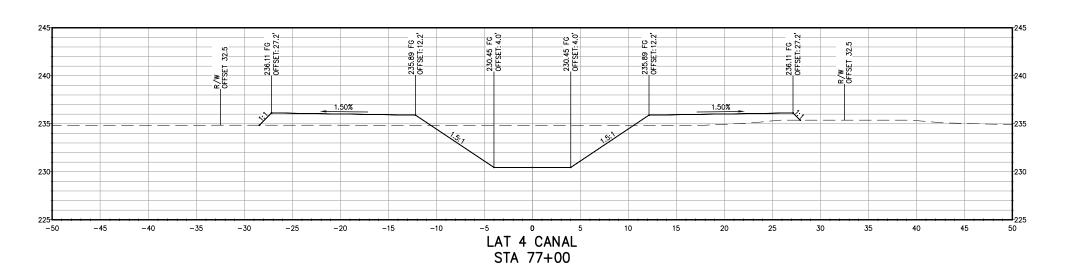
ROJECT NO: 315920002

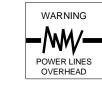
PHASE: DES

SHEET **55**



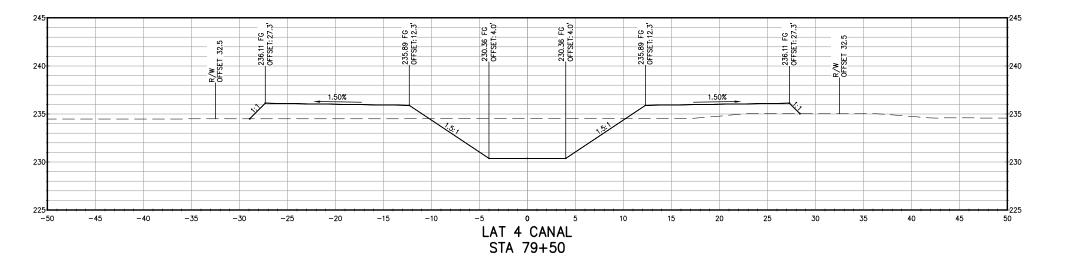


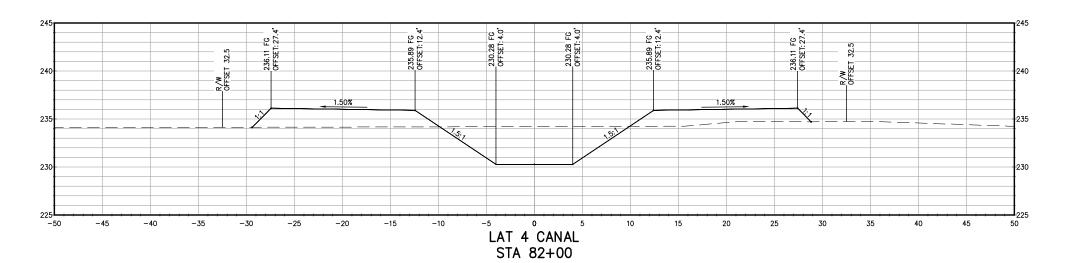


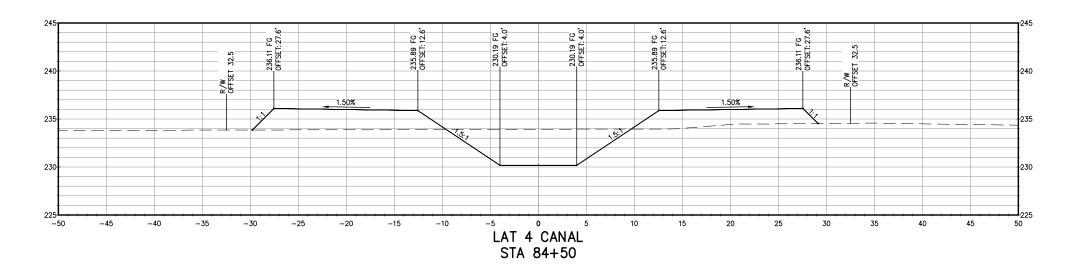












PIXLEY IRRIGATION DISTRICT
TULARE COUNTY
LAT 4 SECTIONS

LATERAL 4 CANAL PROJECT

79+50 - 84+50.dwg -Christopher

DESIGN ENGINEER: MATT KLINCHUCH LICENSE NO: 83357

DRAFTED BY: CHECKED BY: MTK

DATE: 01/26/2022

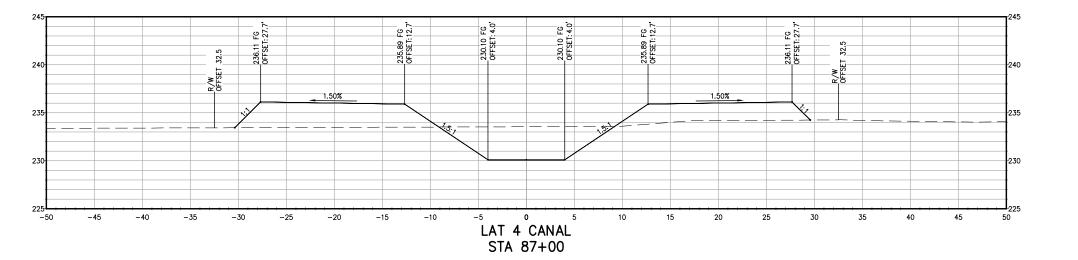
JOB NO: 315920002 ROJECT NO: 315920002 PHASE: DES

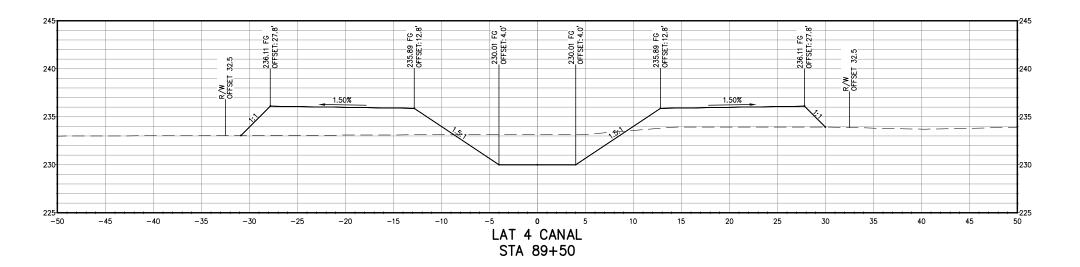
SHEET **56**

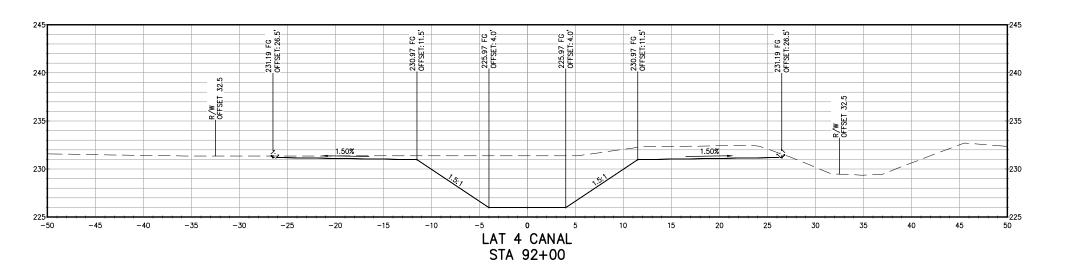














PIXLEY IRRIGATION DISTRICT
TULARE COUNTY
LAT 4 SECTIONS

87+00 -

LATERAL 4 CANAL PROJECT

| PROV(PRITCH | CONSULTIN | An Employee Ow | 130 NORTH GAR | SEG /626_1166_EAV |
|-----------------|-----------|----------------|---------------|-------------------|
| ESIGN ENGIN | EER | : | | |
| MATT KL | INC | ΗU | СН | |
| ICENSE NO: | | | | |
| | | | | |

DRAFTED BY: CHECKED BY: MTK

DATE: 01/26/2022

JOB NO: 315920002 ROJECT NO: 315920002

PHASE: DES

SHEET **57**













PIXLEY IRRIGATION DISTRICT TULARE COUNTY LAT 4 SECTIONS

94+50 -

LATERAL 4 CANAL PROJECT

DESIGN ENGINEER: MATT KLINCHUCH LICENSE NO: 83357

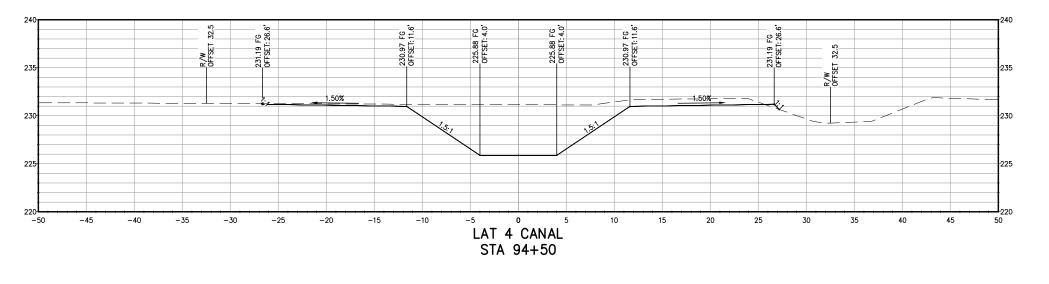
DRAFTED BY: CHECKED BY: MTK

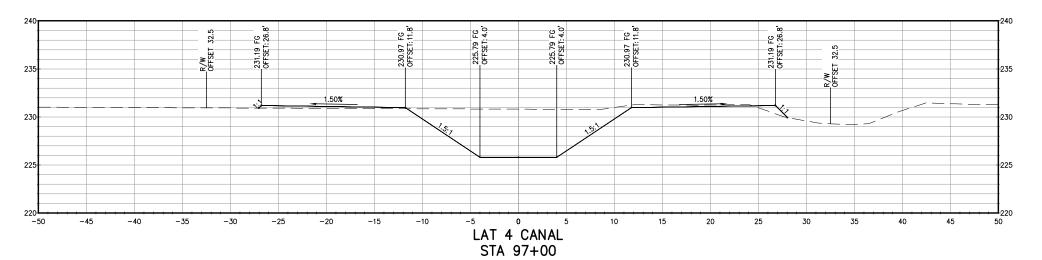
DATE: 01/26/2022

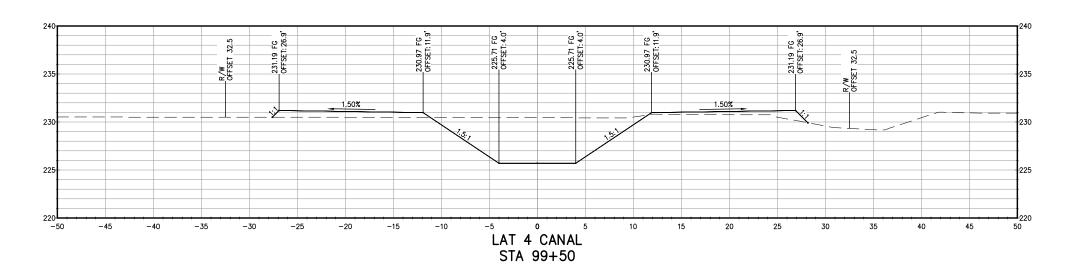
JOB NO: 315920002


ROJECT NO: 315920002 PHASE: DES

SHEET 58 58 OF 86






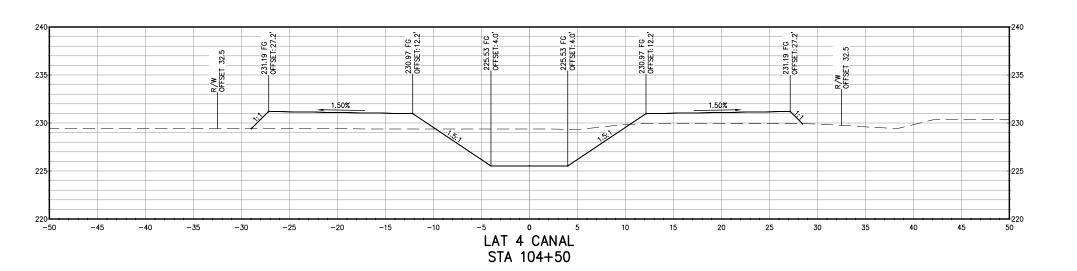












LAT 4 CANAL STA 102+00

235

230

225

220 -50

-45

-40

-35

-30

-25

-20

-15

-10

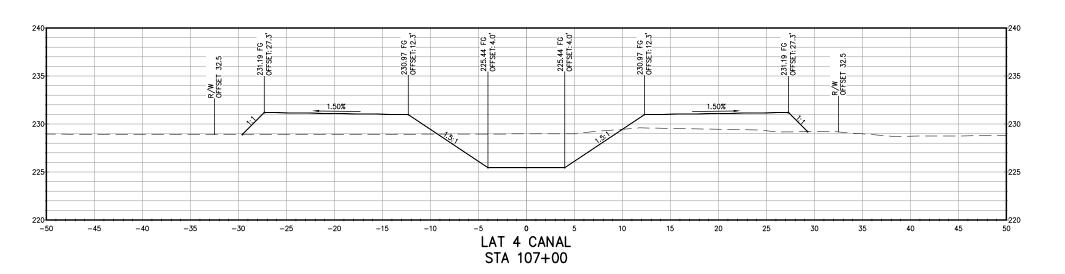
230.97 FG OFFSET: 12.0'

20

25

35

45





NOT FOR CONSTRUCTION 1/26/2022

PIXLEY IRRIGATION DISTRICT TULARE COUNTY LAT 4 SECTIONS 102+00 - 107+00

LATERAL 4 CANAL PROJECT

DESIGN ENGINEER: MATT KLINCHUCH LICENSE NO: 83357

DRAFTED BY: CHECKED BY: MTK

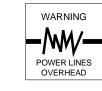
DATE: 01/26/2022

JOB NO: 315920002

ROJECT NO: 315920002

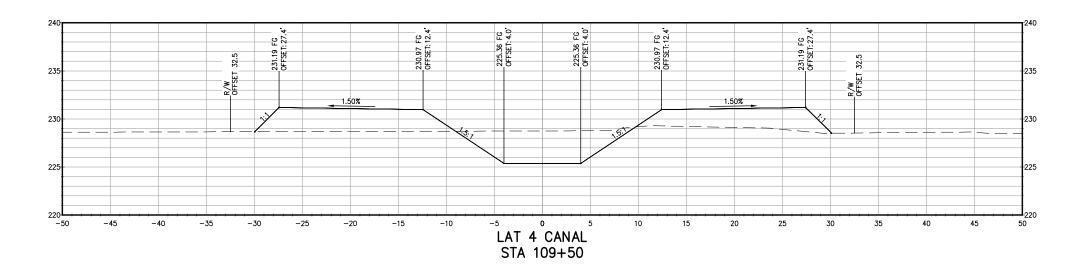
PHASE: DES

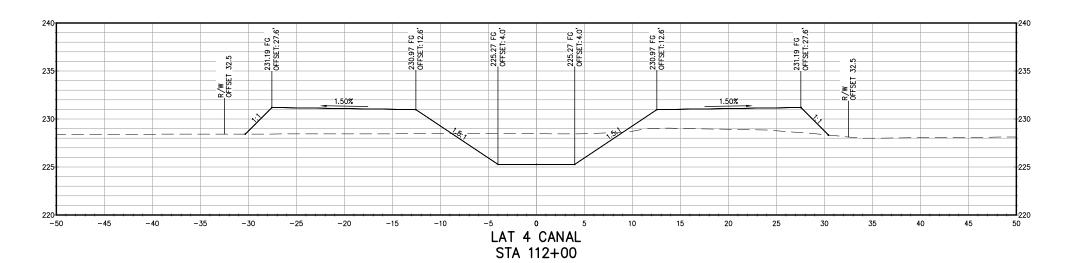
SHEET **59**

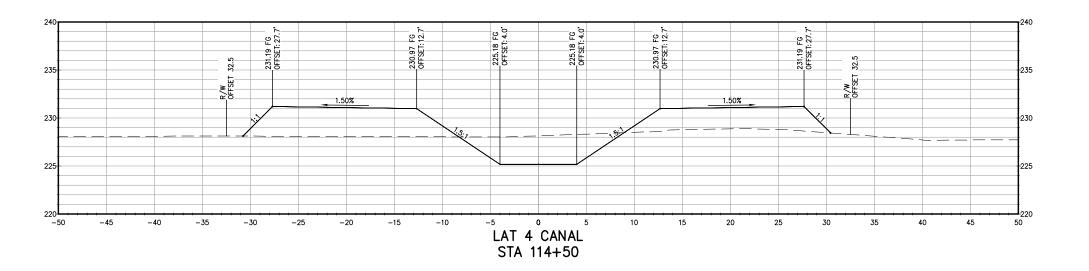














PIXLEY IRRIGATION DISTRICT TULARE COUNTY LAT 4 SECTIONS

LATERAL 4 CANAL PROJECT

| PROVOST PRITCHAR | CONSULTING GRO | An Employee Owned Com | VISALIA CALIFORNIA 93391- | 6-1166 FAX 55 | and business |
|---------------------|----------------|-----------------------|---------------------------|---------------|--------------|
| IGN ENGIN | EER | : 'HIT | СН | | |

MATT KI LICENSE NO: 83357

DRAFTED BY: CHECKED BY: MTK

DATE: 01/26/2022

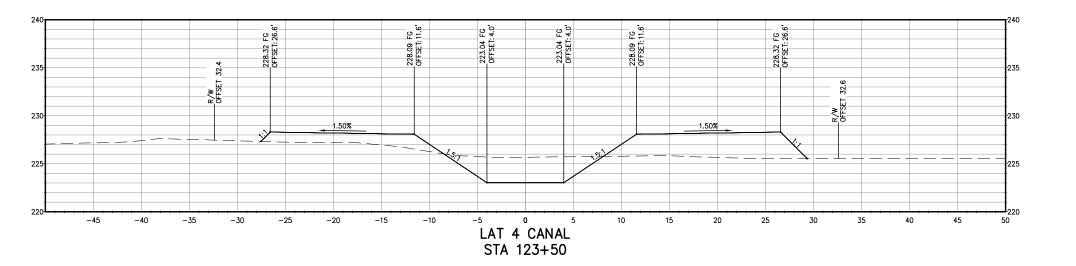
JOB NO: 315920002 ROJECT NO: 315920002 PHASE: DES

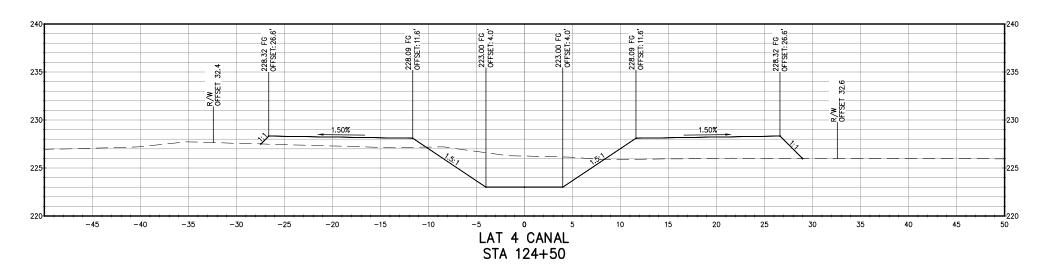
SHEET 60 **60** OF **86**

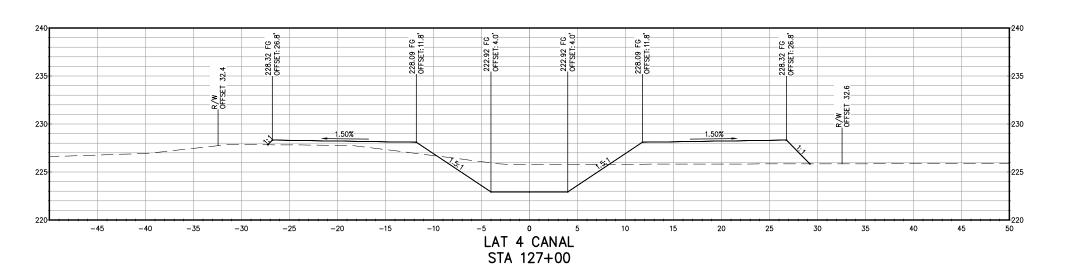












PIXLEY IRRIGATION DISTRICT TULARE COUNTY LAT 4 SECTIONS

LATERAL 4 CANAL PROJECT

DESIGN ENGINEER: MATT KLINCHUCH LICENSE NO: 83357

DRAFTED BY: CHECKED BY: CBC MTK

DATE: 01/26/2022

JOB NO: 315920002

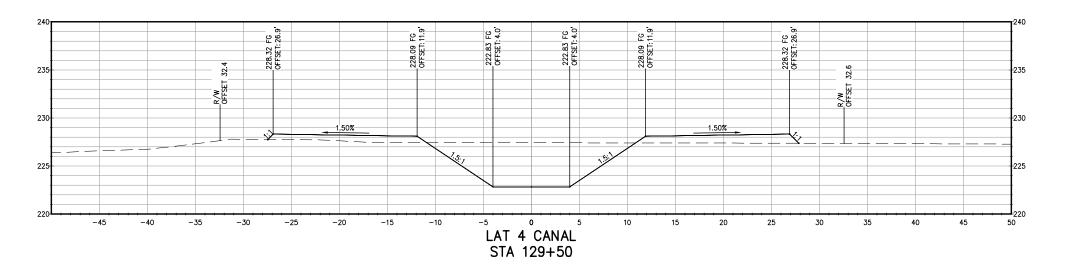
ROJECT NO: 315920002 PHASE: DES

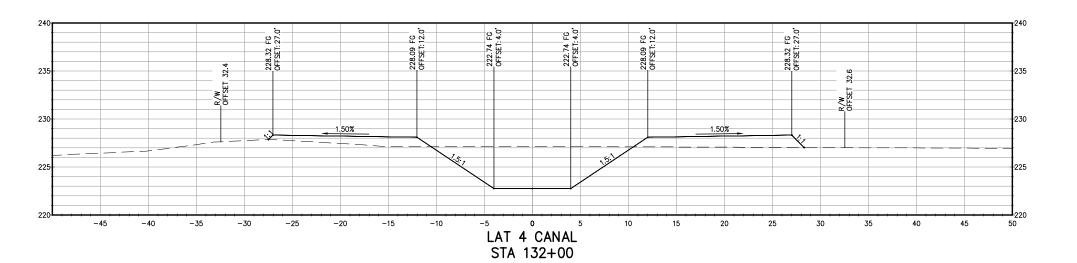
SHEET 61 **61** OF **86**

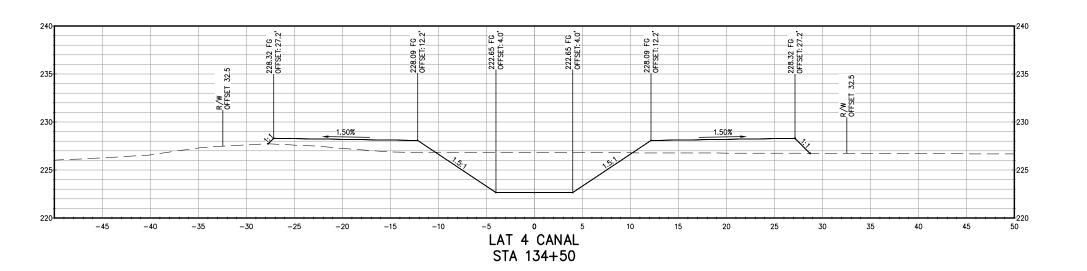














PIXLEY IRRIGATION DISTRICT TULARE COUNTY LAT 4 SECTIONS

LATERAL 4 CANAL PROJECT

T SCR KND Company Company STREET STREET STREET STREET STREET STREET ASSECTION (636–1177

| | PROVOS PRITCHA | CONSULTING | An Employee Owned (| VISALIA, CALIFORNIA 93: | 559/636-1166 FAX 559/ |
|------------------------------------|-------------------|------------|---------------------|-------------------------|-----------------------|
| DESIGN ENGINEER: MATT KLINCHUCH | | | | | |

DRAFTED BY: CHECKED BY: CBC MTK

DATE: 01/26/2022 JOB NO: 315920002

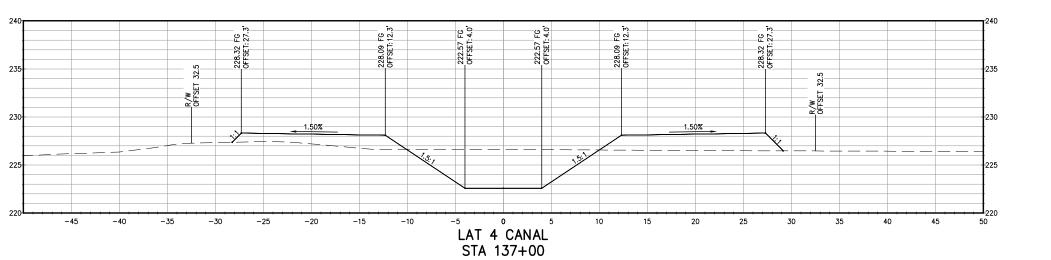
ROJECT NO: 315920002 PHASE: DES

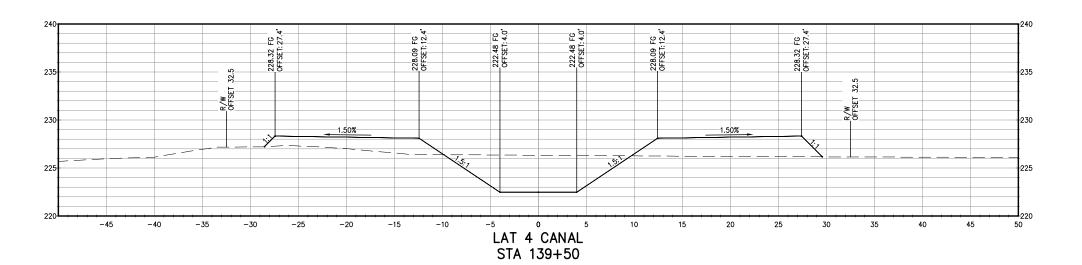
SHEET 62 **62** OF **86**

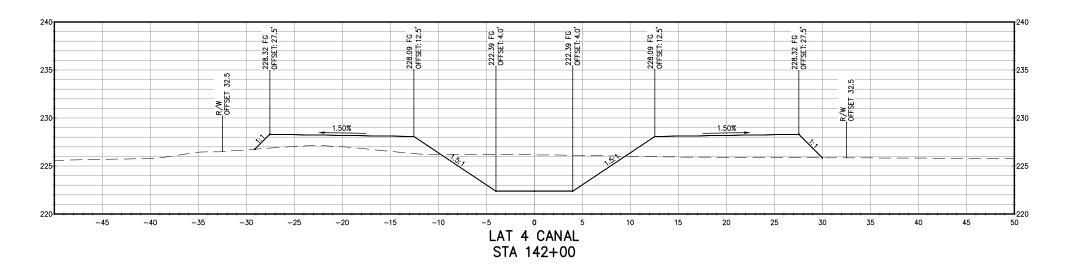














PIXLEY IRRIGATION DISTRICT TULARE COUNTY LAT 4 SECTIONS

LATERAL 4 CANAL PROJECT

DESIGN ENGINEER: MATT KLINCHUCH LICENSE NO: 83357 DRAFTED BY: CHECKED BY: CBC MTK

DATE: 01/26/2022

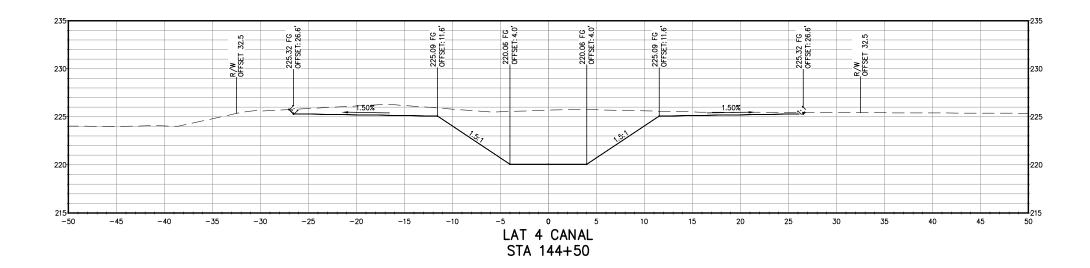
JOB NO: 315920002 ROJECT NO: 315920002 PHASE: DES

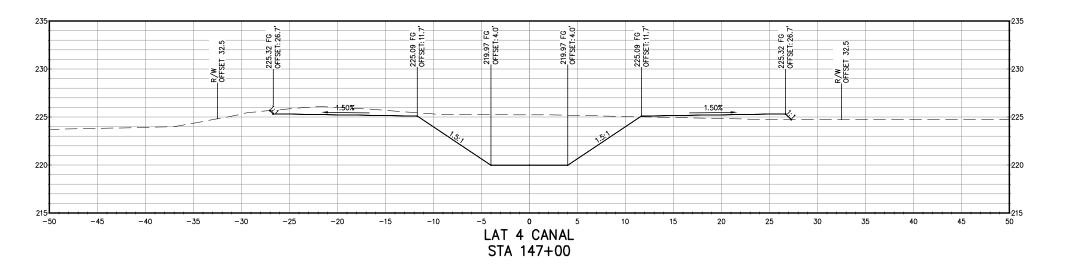
SHEET **63 63** OF **86**

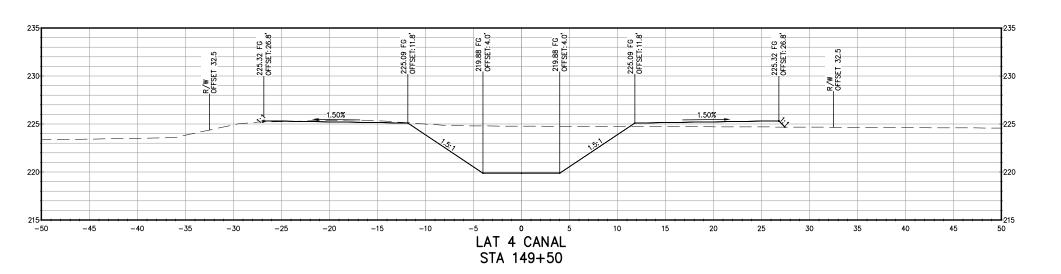












PIXLEY IRRIGATION DISTRICT TULARE COUNTY LAT 4 SECTIONS

LATERAL 4 CANAL PROJECT

DESIGN ENGINEER: MATT KLINCHUCH LICENSE NO: 83357

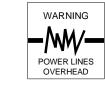
DRAFTED BY: CHECKED BY: MTK

DATE: 01/26/2022

JOB NO: 315920002 ROJECT NO: 315920002

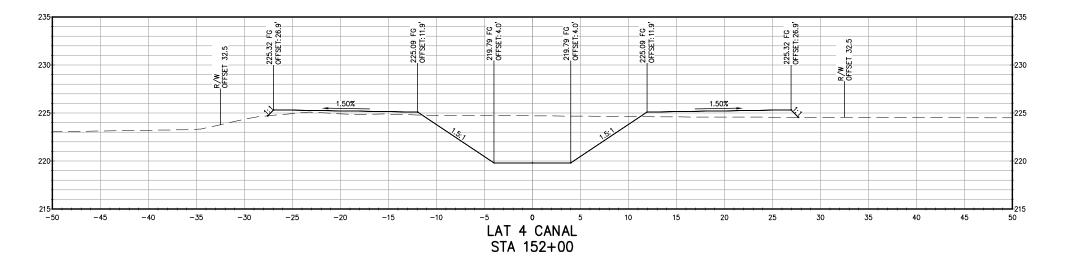
PHASE: DES

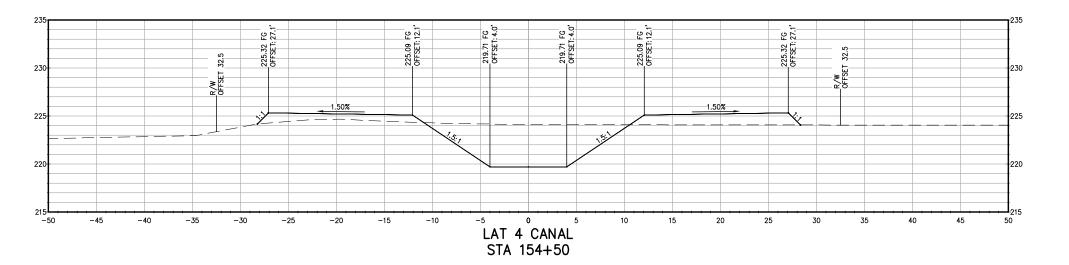
SHEET 64

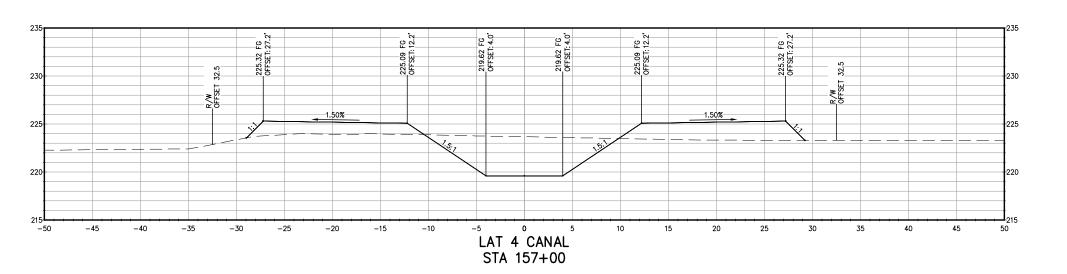














PIXLEY IRRIGATION DISTRICT TULARE COUNTY LAT 4 SECTIONS

LATERAL 4 CANAL PROJECT

DESIGN ENGINEER: MATT KLINCHUCH LICENSE NO: 83357

DRAFTED BY: CHECKED BY: MTK

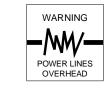
DATE: 01/26/2022

JOB NO: 315920002

ROJECT NO: 315920002

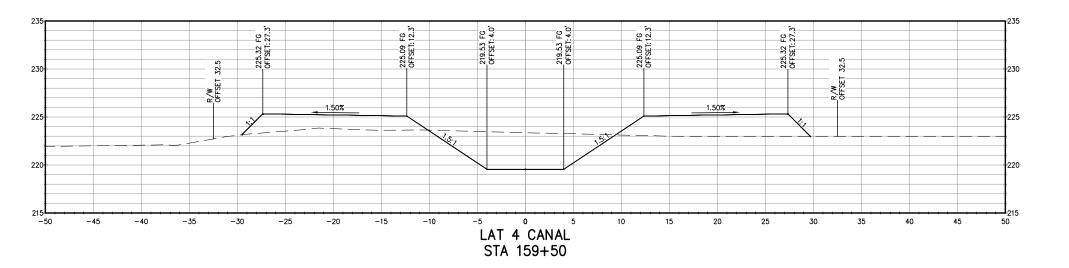
PHASE: DES

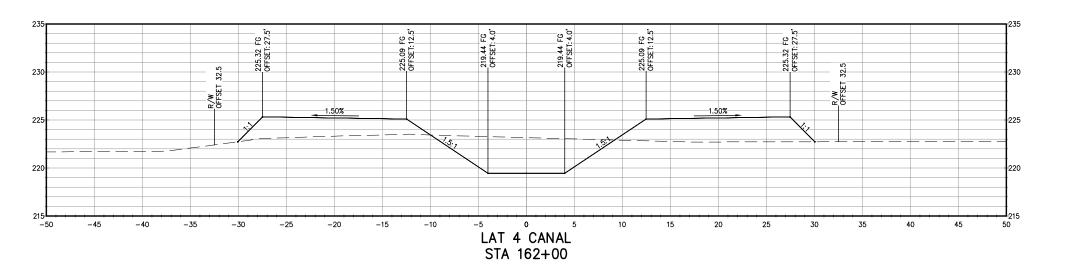
SHEET 65

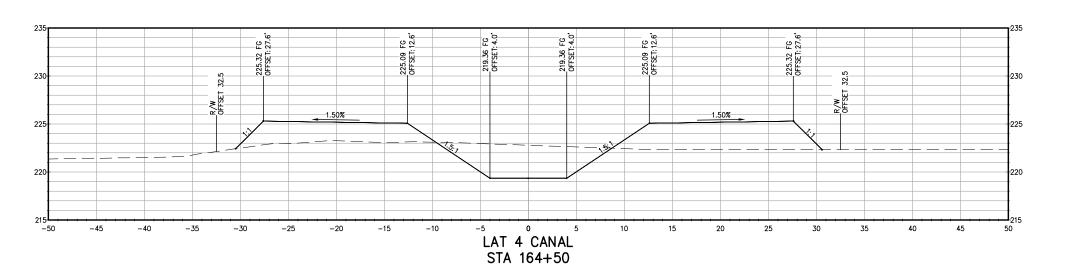














PIXLEY IRRIGATION DISTRICT TULARE COUNTY LAT 4 SECTIONS

LATERAL 4 CANAL PROJECT

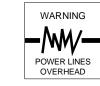
| PRC PRIT | CONSC | An Employ | 130 NOI VISALIA, CA | one) one |
|-------------|-------|-----------|------------------------|----------|
| ESIGN ENGIN | | | | |
| MATT KL | INC | HU | CH | |
| CENSE NO: | | | | |
| 83357 | | | | |

DATE: 01/26/2022

JOB NO: 315920002 ROJECT NO: 315920002

PHASE: DES

SHEET 66 **66** OF **86**













PIXLEY IRRIGATION DISTRICT TULARE COUNTY LAT 4 SECTIONS

LATERAL 4 CANAL PROJECT

DESIGN ENGINEER: MATT KLINCHUCH LICENSE NO: 83357

DRAFTED BY: CHECKED BY: MTK

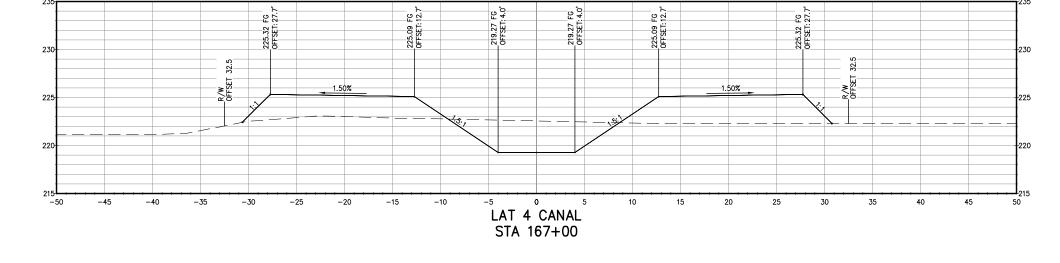
DATE: 01/26/2022

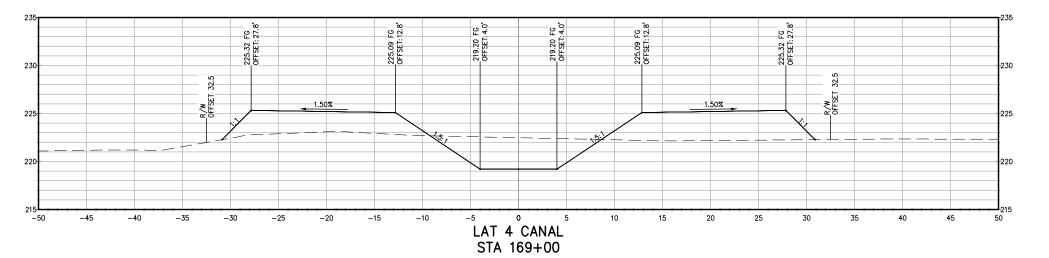
JOB NO: 315920002

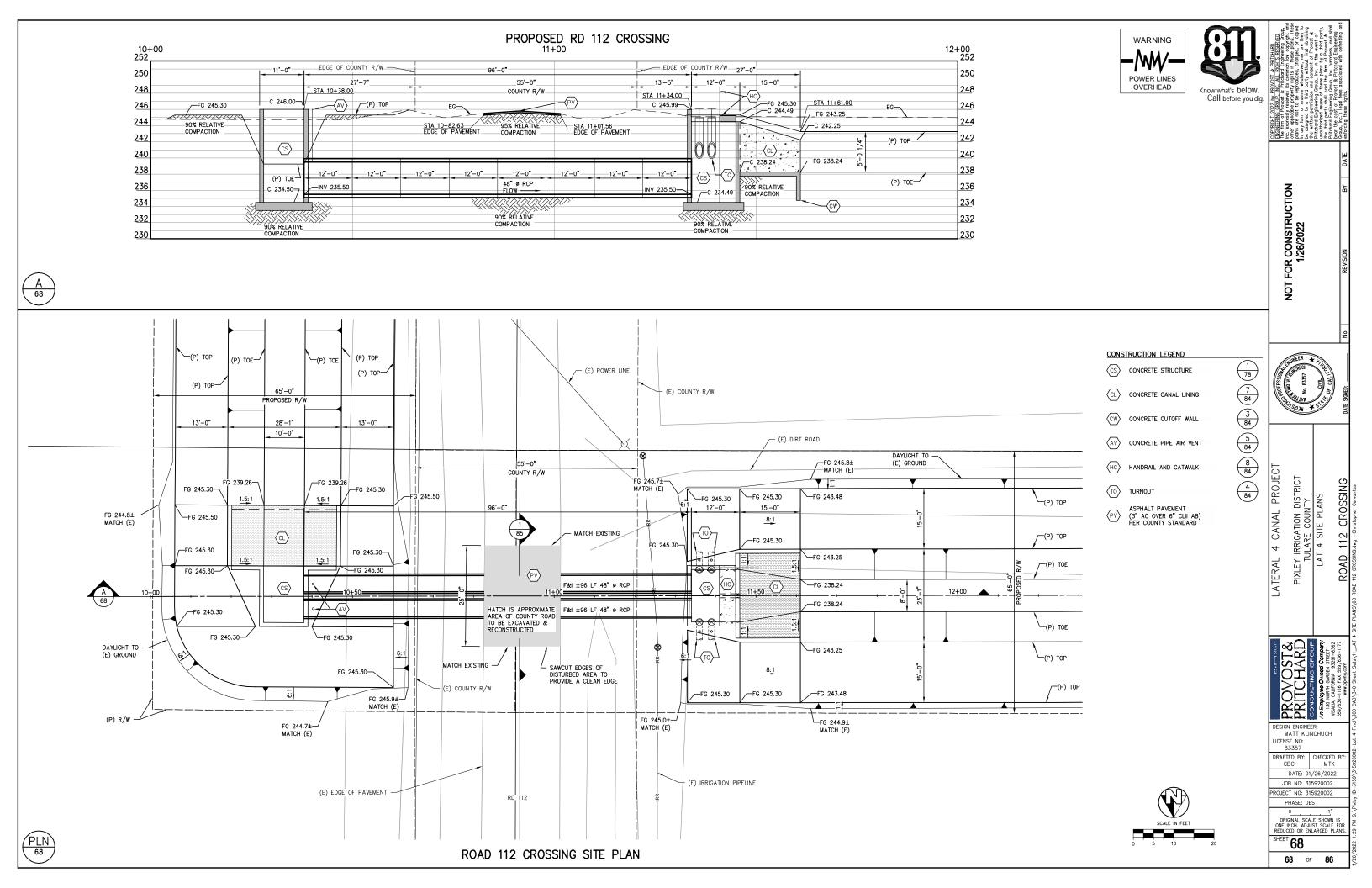
ROJECT NO: 315920002 PHASE: DES

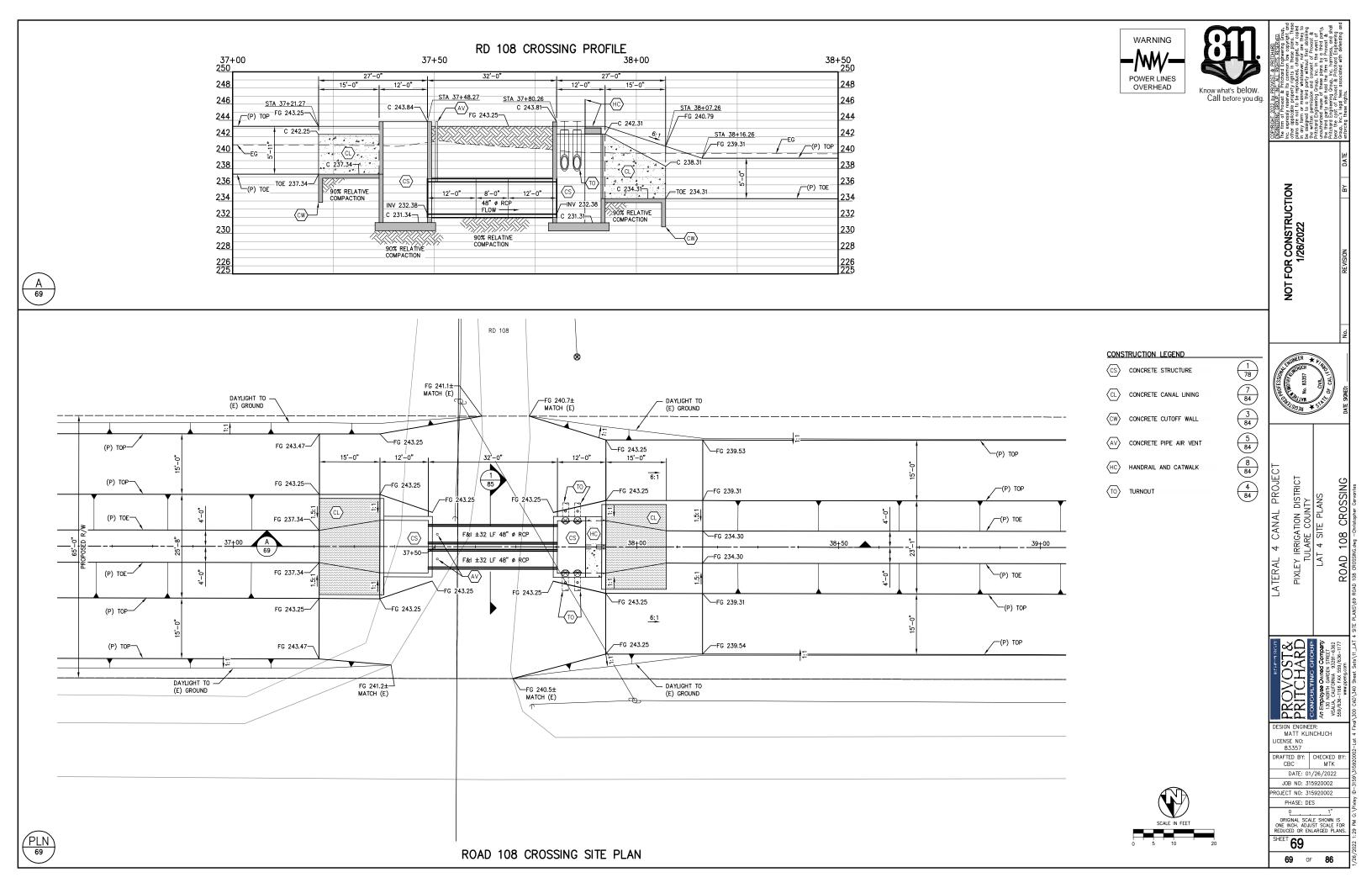
67 OF **86**

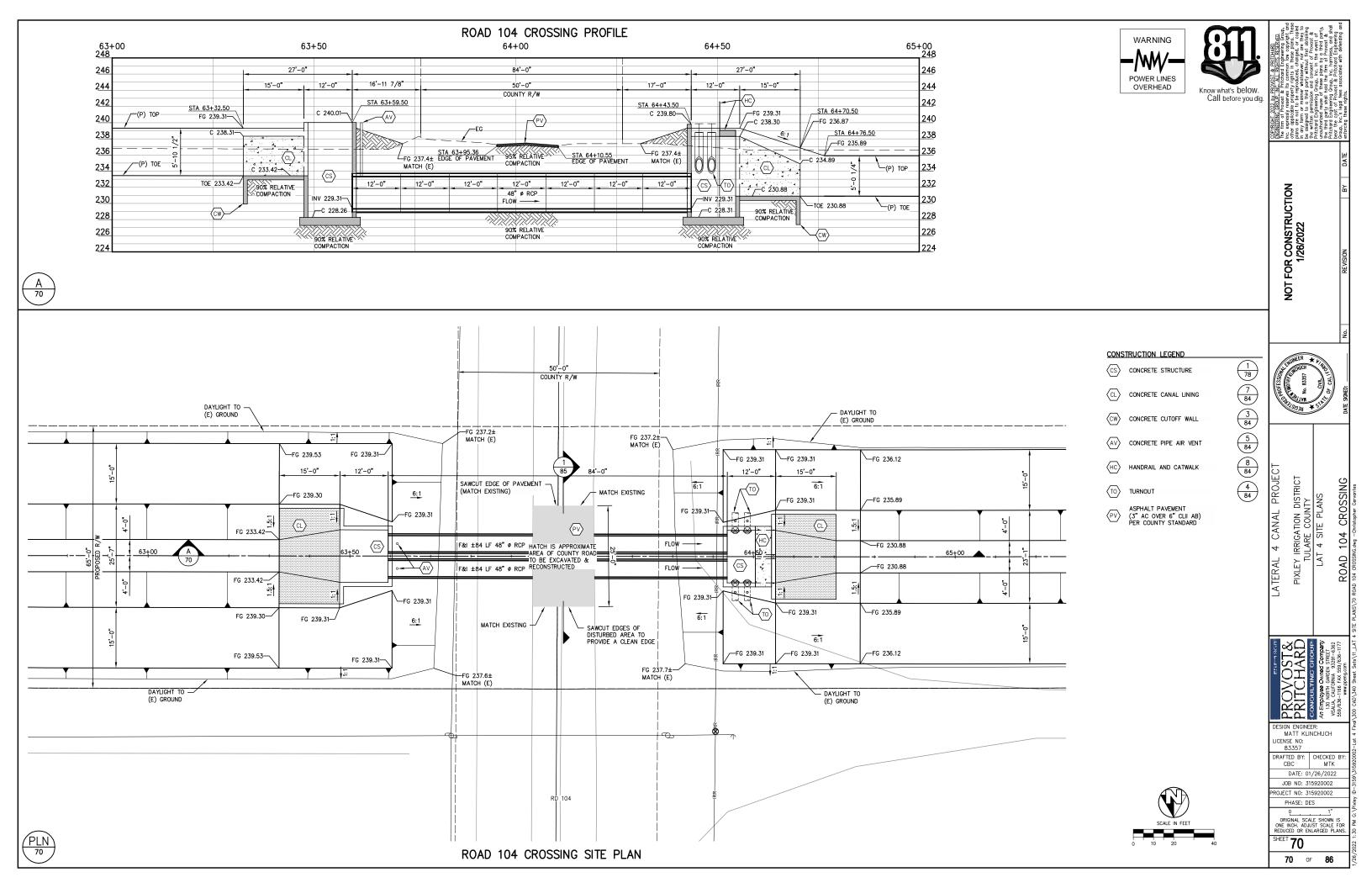
SHEET **67**

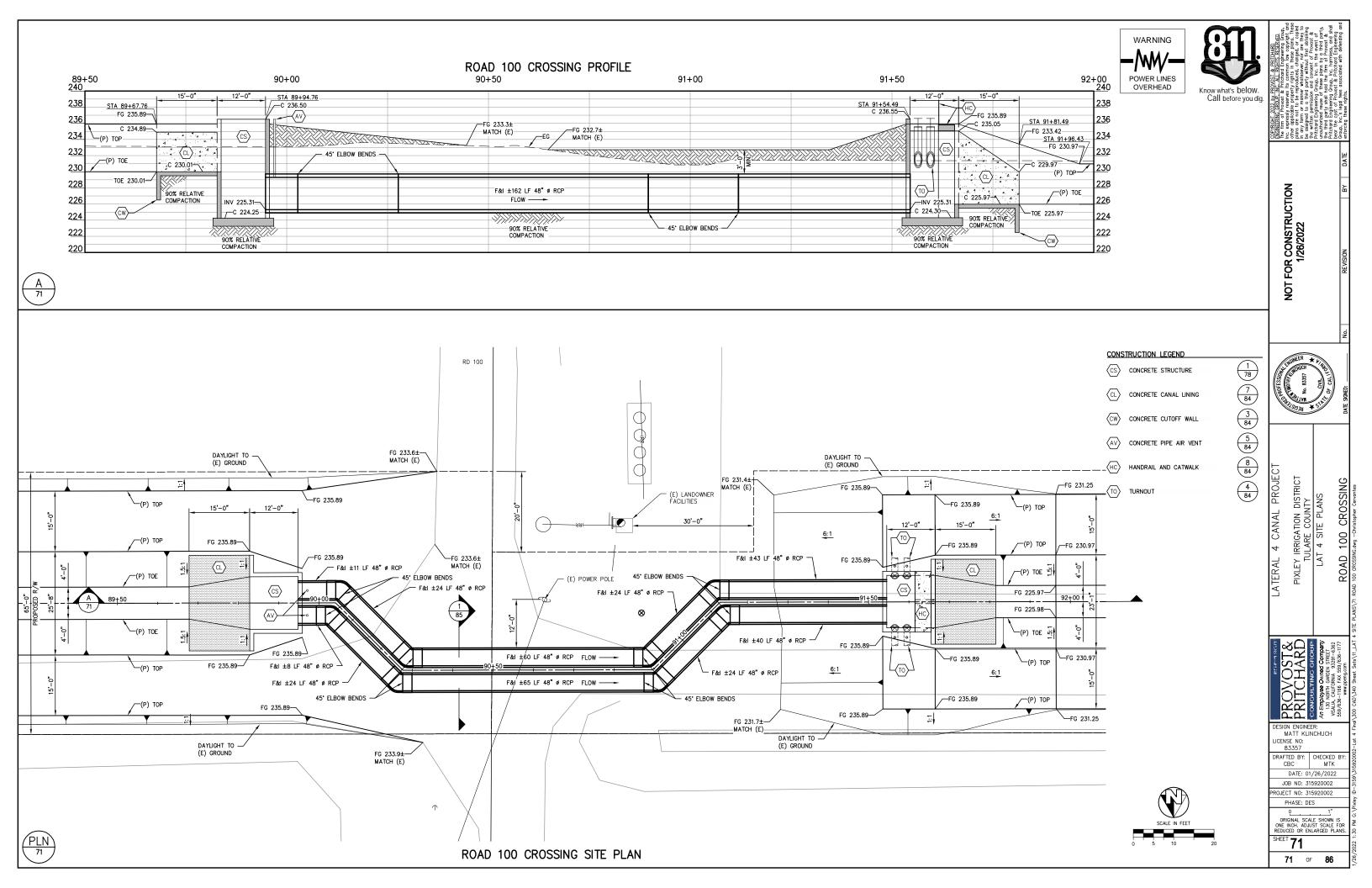


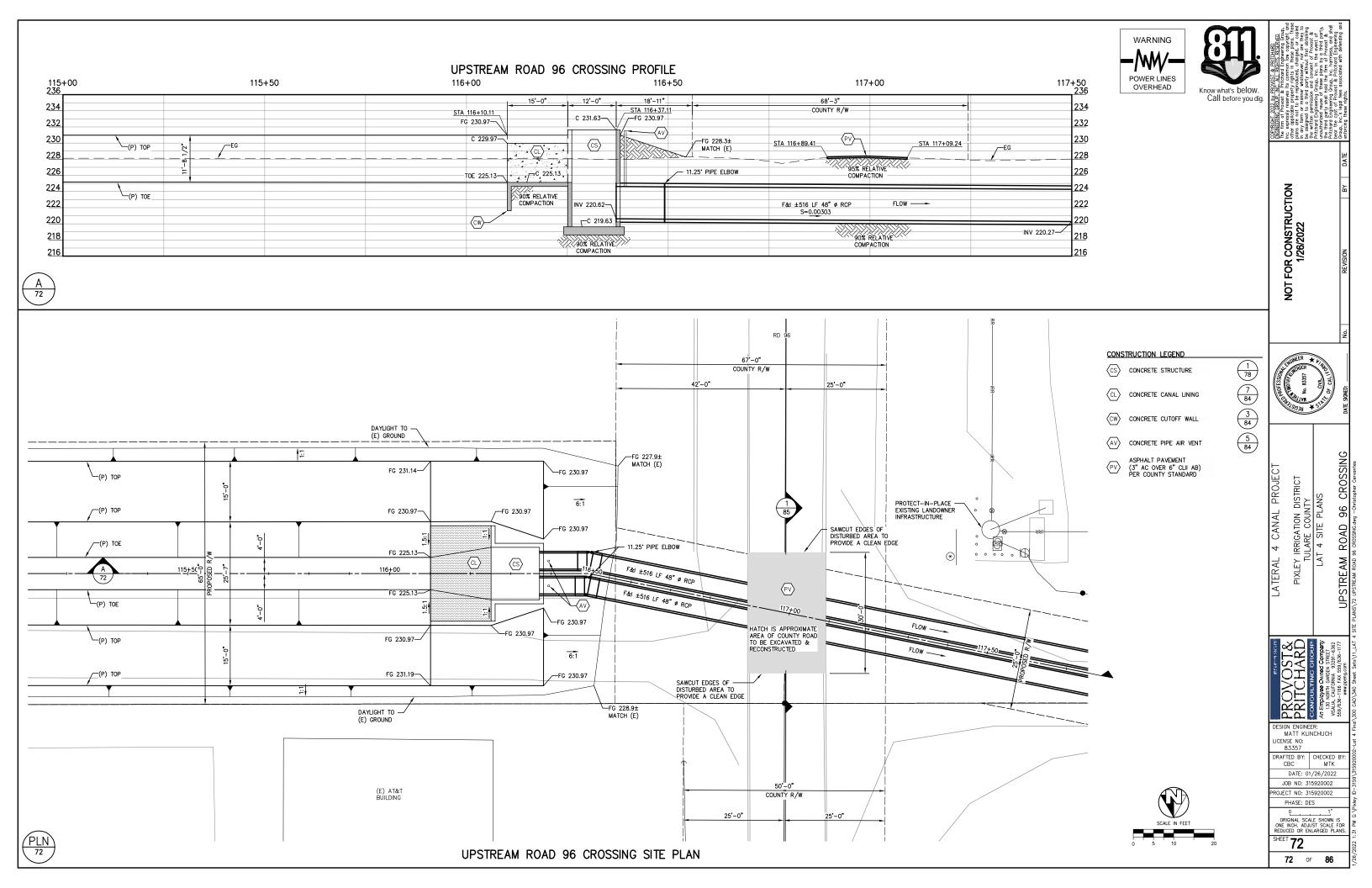


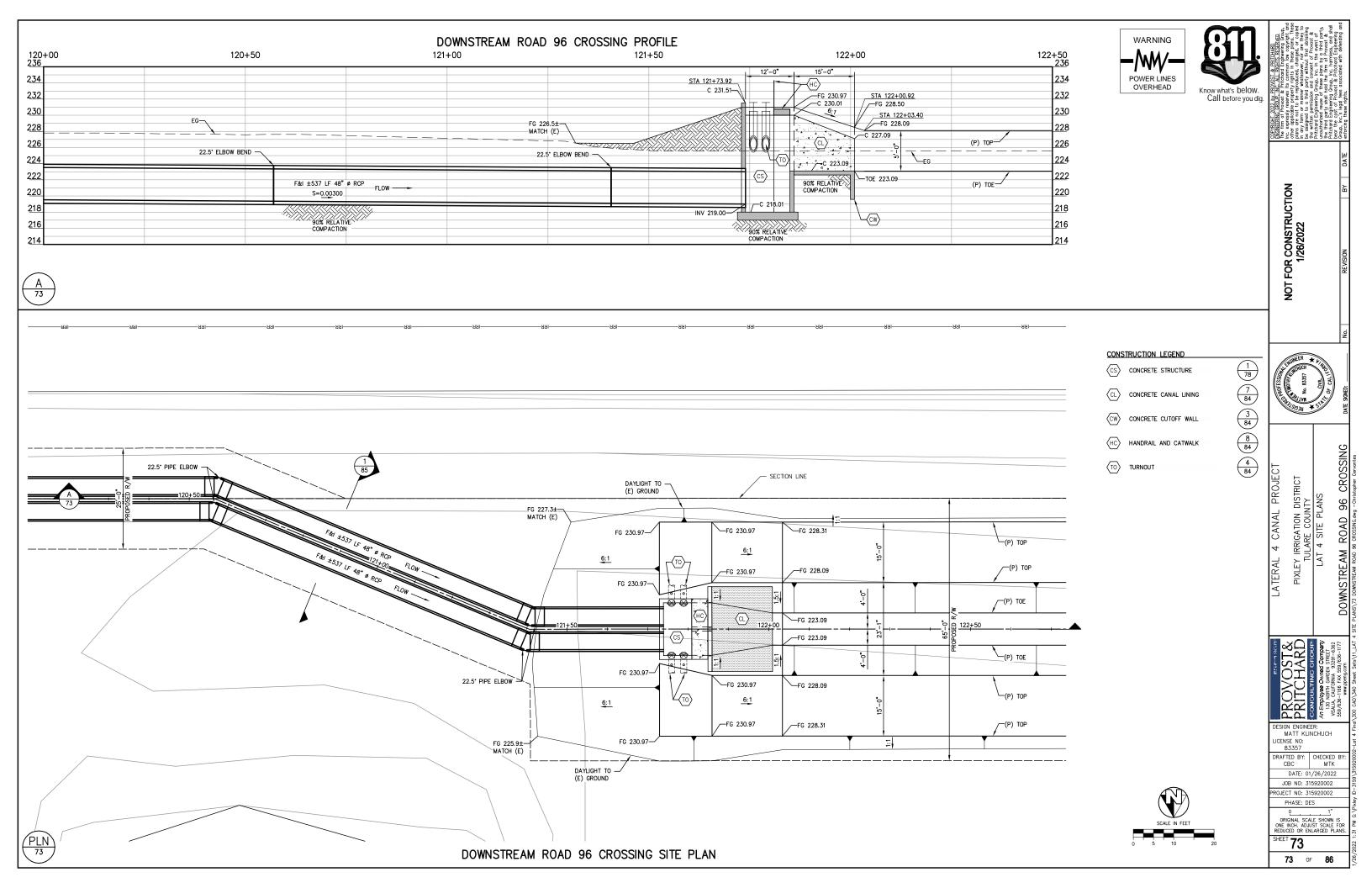


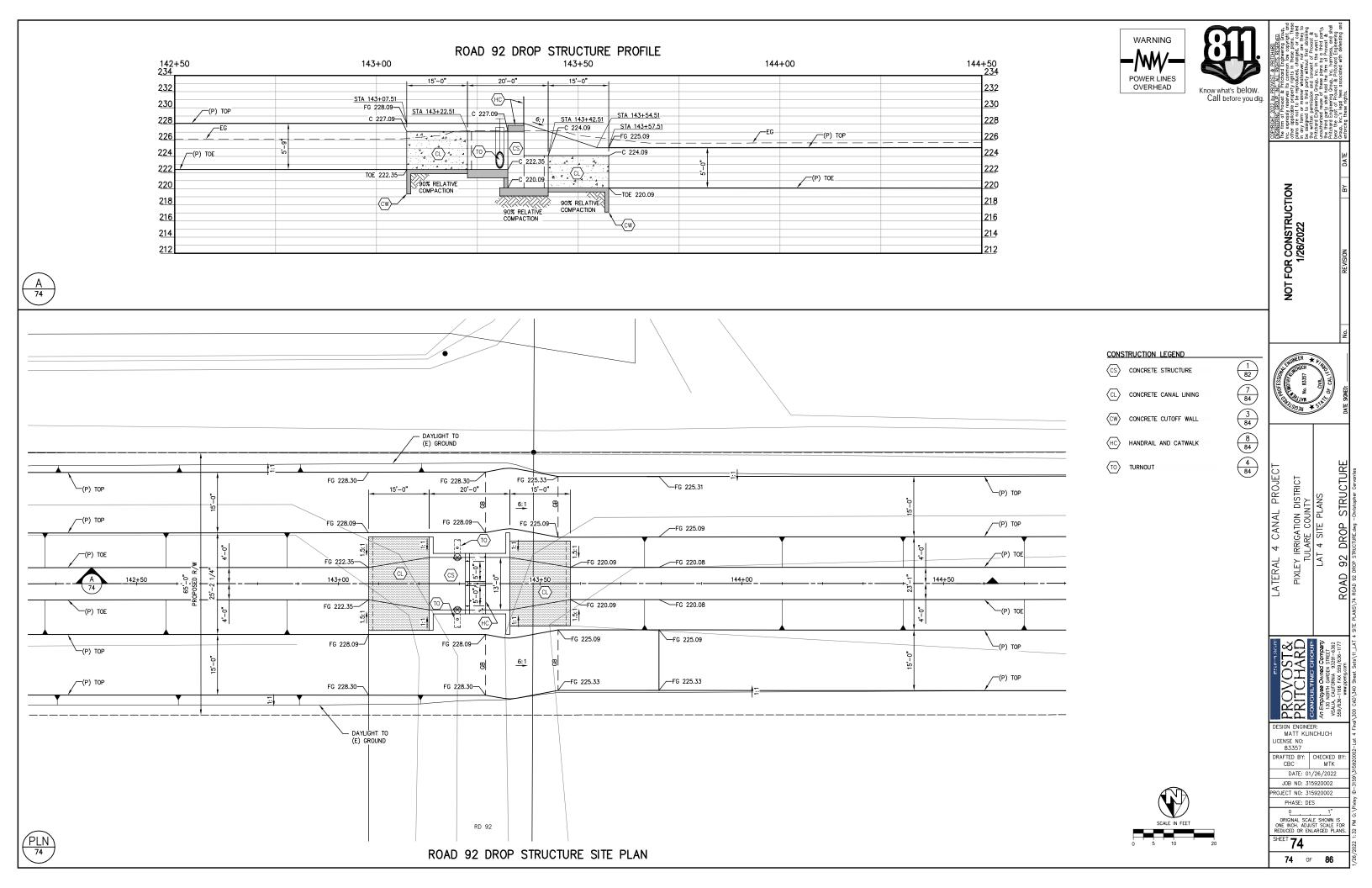


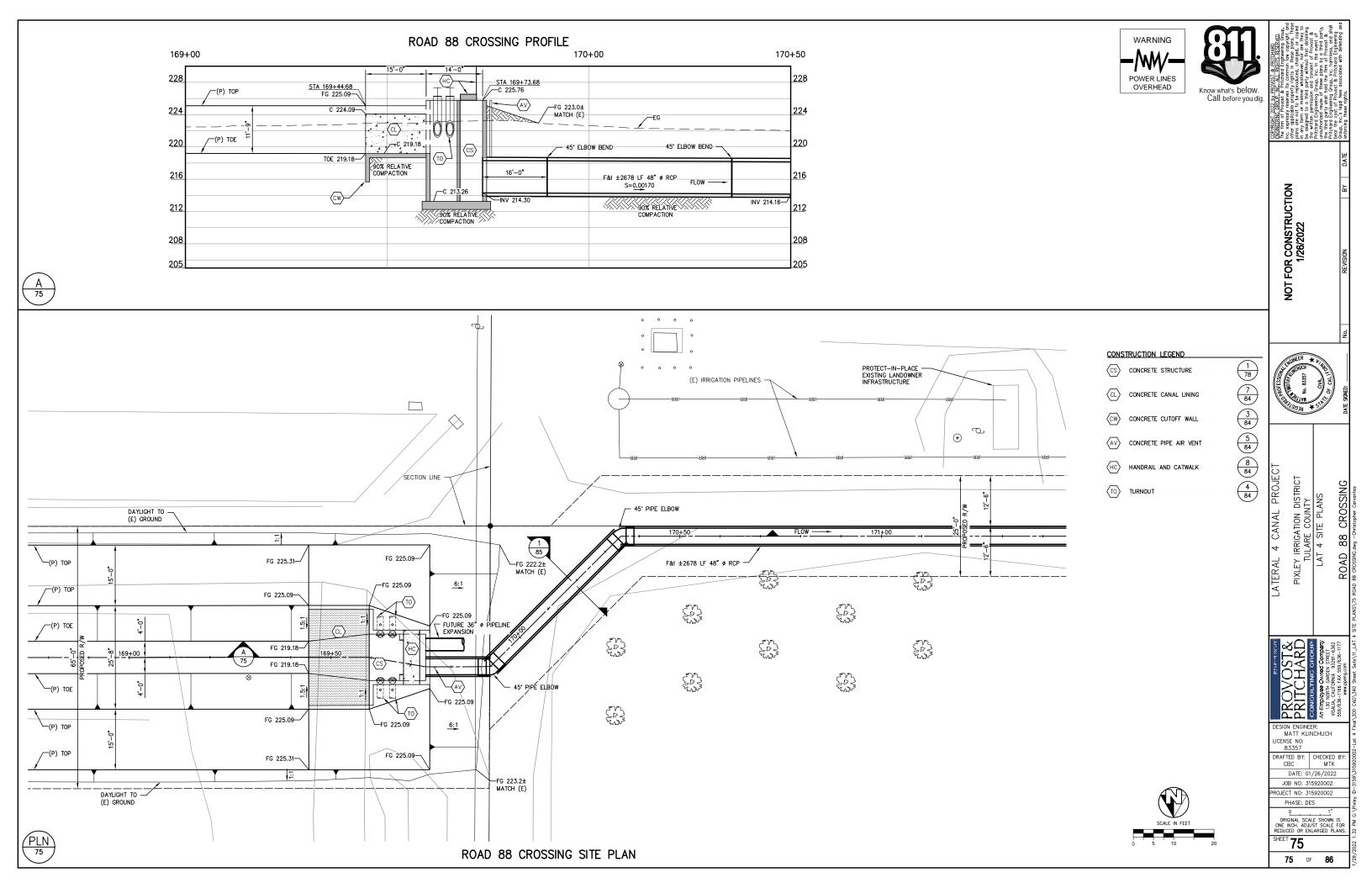


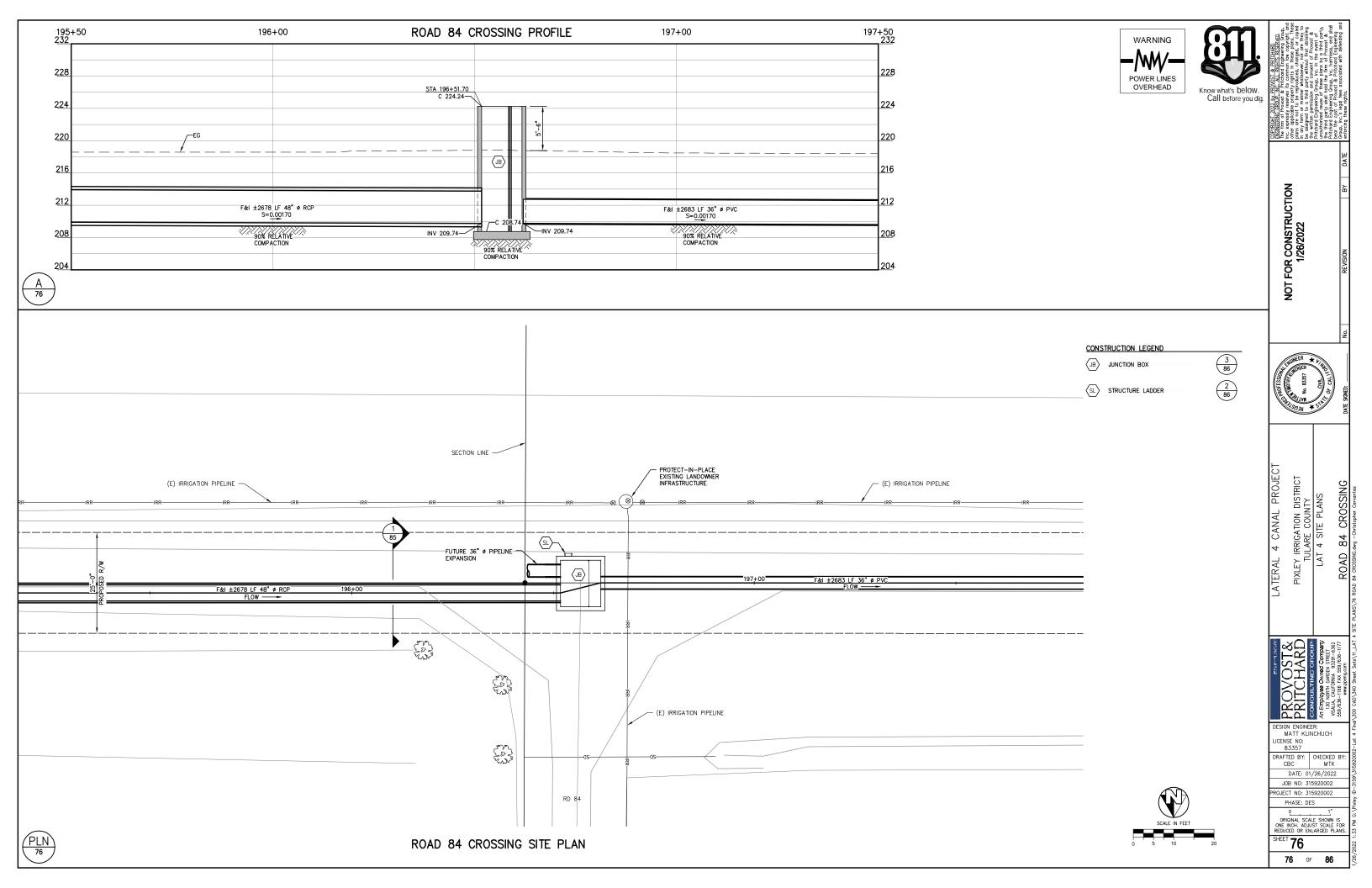


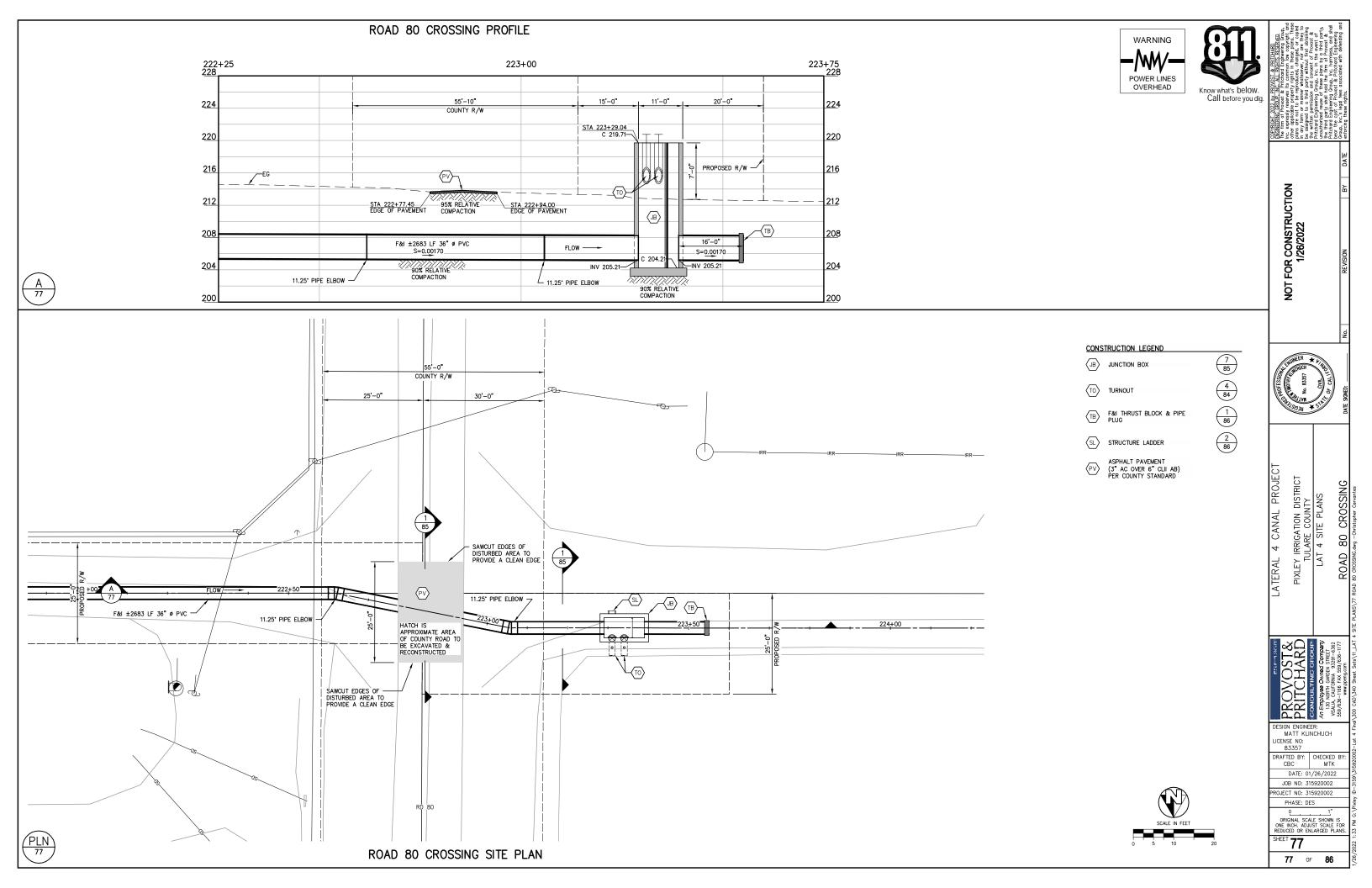


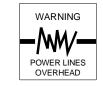












16'-4"

15'-0"

12'-0" 15'-0" 4'-0" 12'-0" 15'-0" 4'-0" 12'-0" 15'-0" 4'-0"

12'-0"

12'-0" 12'-0" 12'-0"

3'-11"

SECTION E



(H) 14'-4"

13'-0"

4'-10"

15'-0" 4'-0" 13'-0" 15'-0" 4'-0" 13'-0"



NOT FOR CONSTRUCTION 1/26/2022

ROAD CROSSING DIMENSIONS

PIXLEY IRRIGATION DISTRICT TULARE COUNTY STRUCTURAL DETAILS

LATERAL 4 CANAL PROJECT

DESIGN ENGINEER: MATT KLINCHUCH LICENSE NO: 83357

DRAFTED BY: CHECKED BY:

DATE: 01/26/2022

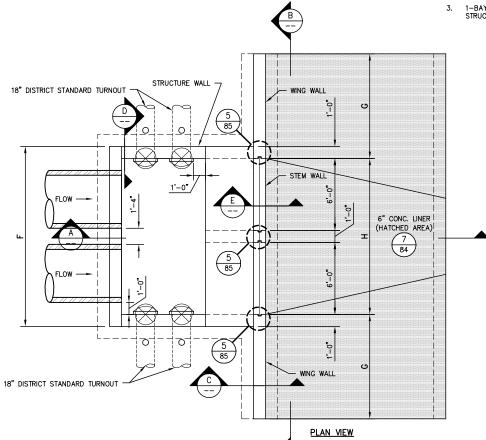
JOB NO: 315920002 ROJECT NO: 315920002 PHASE: DES

ORIGINAL SCALE SHOWN IS ONE INCH. ADJUST SCALE FOR REDUCED OR ENLARGED PLANS

SHEET **78 78** OF **86**

| Structure ID | | | Upstream | Structure | | | | | | | |
|---|--------------|---------------|----------|-----------|----------|--------|---------|--------|-----------------|--------|----|
| | (A) | (B) | (C) | (D) | (E) | (F) | (G) | (H) | Structure ID | (A) | (|
| WM Canal | 11'-6" | 11'-6" | | | 12'-0" | 16'-4" | 4'-4" | 14'-4" | WM Canal | 11'-6" | 10 |
| LAT 3 Diversion | SEE SHEET 80 | | | | | | | | LAT 3 Diversion | 9'-6" | 9 |
| AVE 112 | 16'-9" | 16'-9" | 10'-9" | 6'-0" | 12'-0" | 15'-0" | 5'-10" | 13'-0" | AVE 112 | 16'-9" | 16 |
| RD 112 | 11'-6" | 11'-6" | 4'-10" | 6'-8" | 14'-0" | 12'-0" | 8'-0" | 10'-0" | RD 112 | 11'-6" | 10 |
| RD 108 | 12'-6" | 12'-6" | 6'-0" | 6'-6" | 12'-0" | 15'-0" | 5'-5" | 13'-0" | RD 108 | 12'-6" | 11 |
| RD 104 | 11'-9" | 11'-9" | 5'-2" | 6'-7" | 12'-0" | 15'-0" | 5'-4" | 13'-0" | RD 104 | 11'-6" | 10 |
| RD 100 | 12'-3" | 12'-3" | 5'-9" | 6'-6" | 12'-0" | 15'-0" | 5'-4" | 13'-0" | RD 100 | 12'-3" | 10 |
| RD 96 | 12'-0" | 12'-0" | 5'-6" | 6'-6" | 12'-0" | 15'-0" | 5'-4" | 13'-0" | RD 96 | 13'-6" | 12 |
| RD 88 | 12'-6" | 12'-6" | 5'-11" | 6'-7" | 14'-0" | 13'-6" | 6'-2" | 11'-6" | - | | |
| | | | | | 1 | | - 1'-0" | T | - 1'-0" | | |
| ES SEE SITE PLAN DRAWINGS FI | OR STRUCTUR | RE INVERT | | | S | OIL — | WA1 | TER | SOIL — WAT | ER | |
| ELEVATIONS. | | | | | F/ | ACE | FAC | E | FACE FAC | | |
| TURNOUT INVERT ELEVATIONS THE DISTRICT. | S TO BE DET | ERMINED BY | | | a | - 1 | | Ф | | | |
| | | R RD 88 | | | | | | | | | |
| 1-BAY STRUCTURE ONLY AF STRUCTURE. | PLICABLE FO | IN NO GO | | | | | | | | | - |

3'-0" SECTION C



15'-0"

6" CONC. LINER (HATCHED AREA)

NOTE
REINFORCING DETAILS SHOWN ON SHT. 79

2 TYP. @ ALL WALL/FLOOR JOINTS

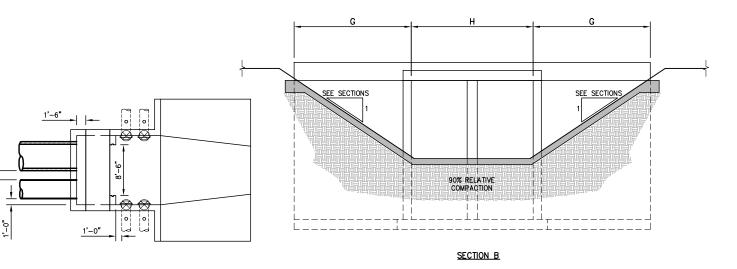
1'-0"

4'-0"

90% RELATIVE COMPACTION

SECTION A

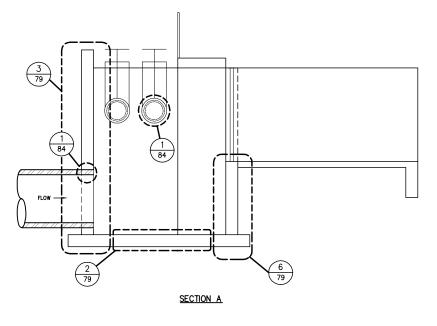
1'-0"

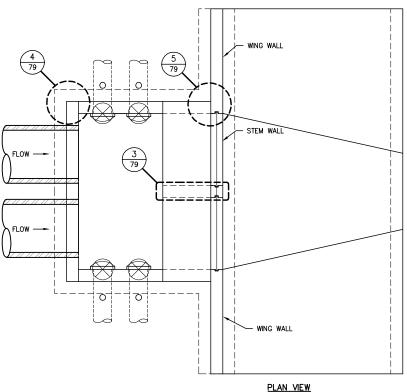


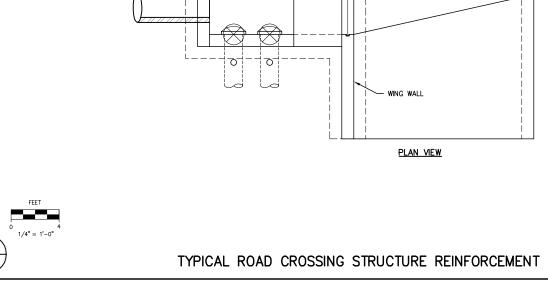
SECTION D

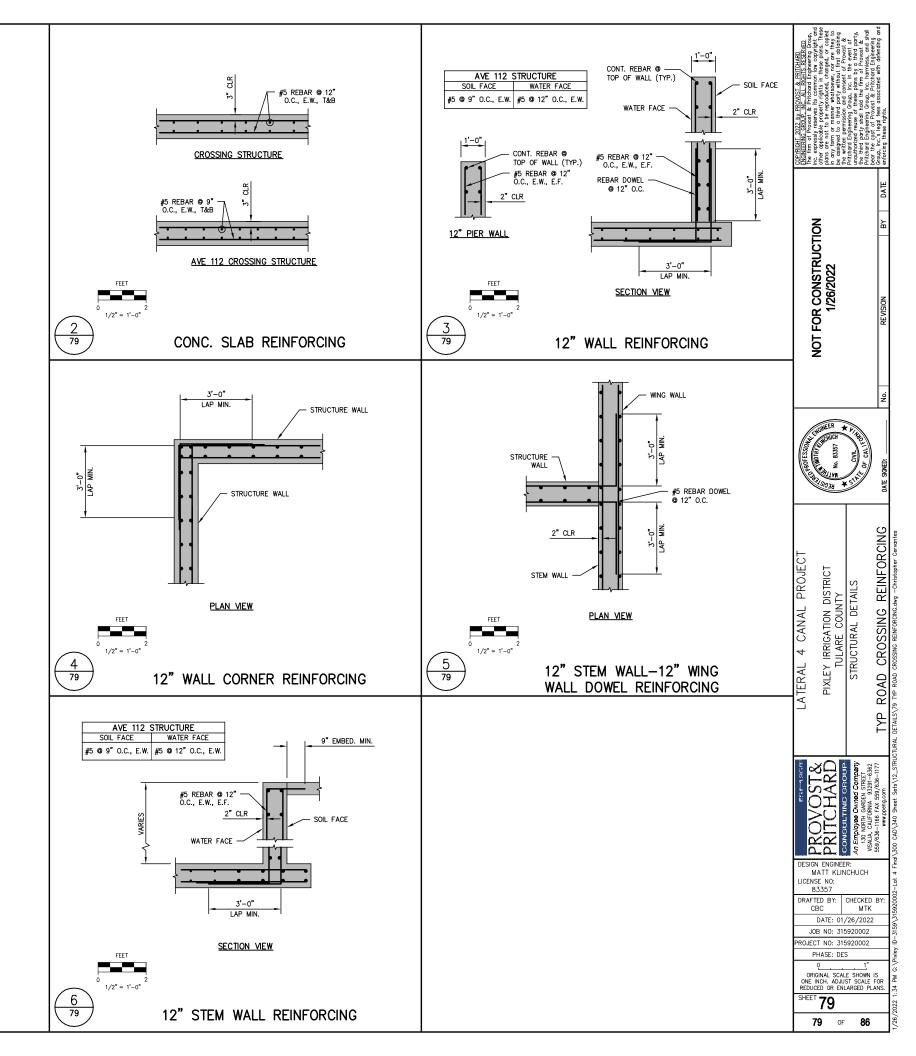
PLAN VIEW (1-BAY)

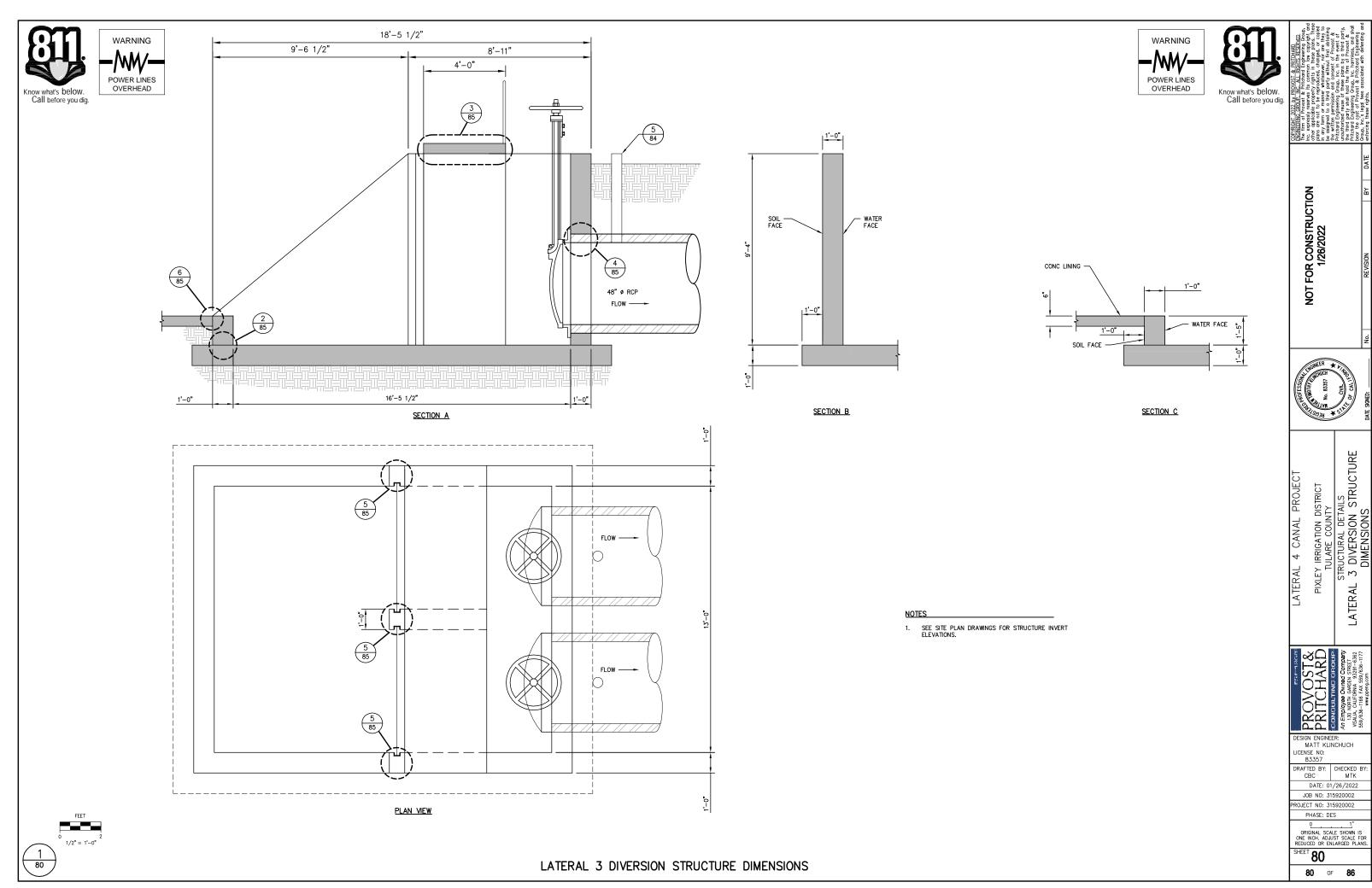


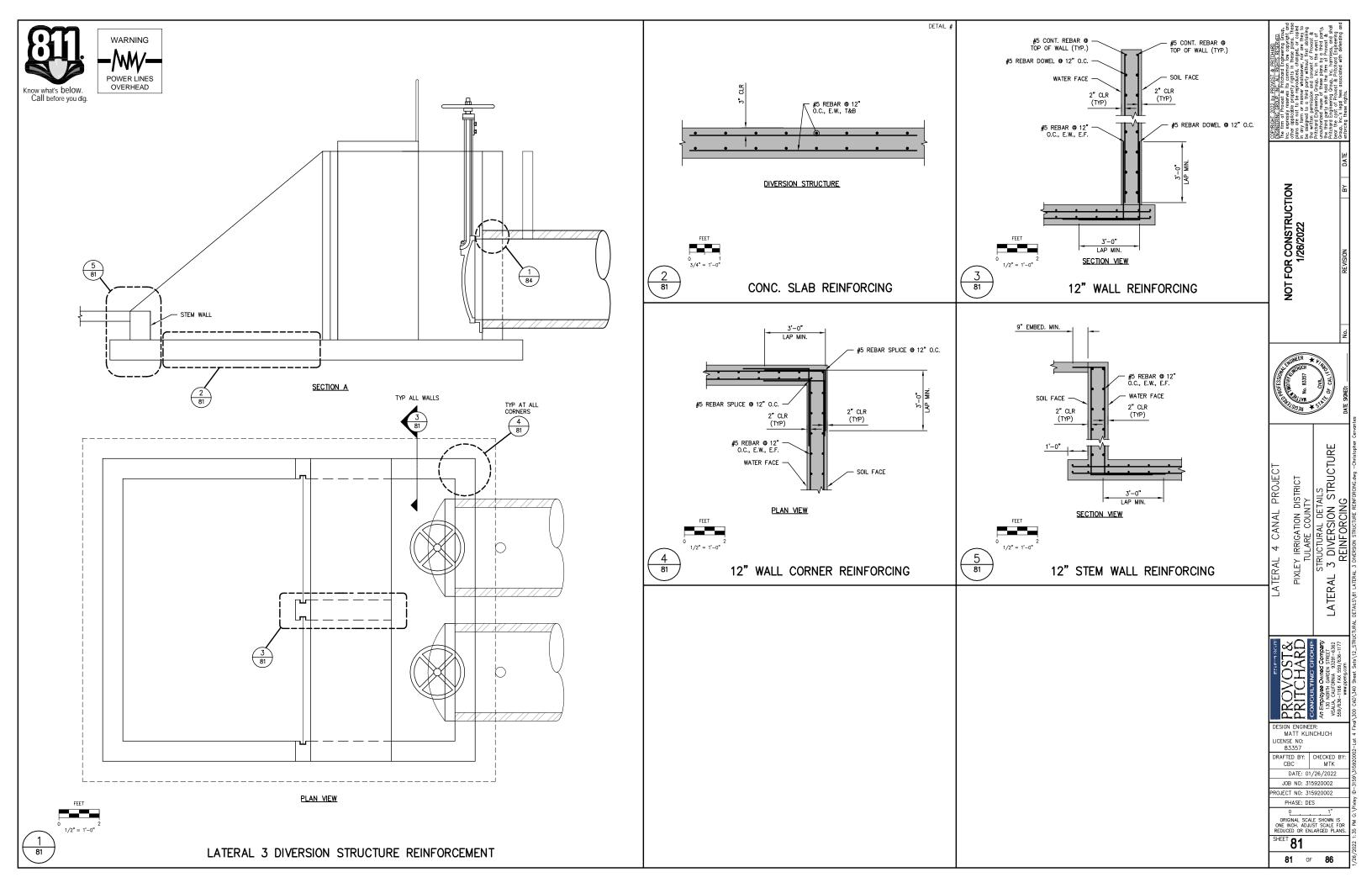




















NOT FOR CONSTRUCTION 1/26/2022

LATERAL 4 CANAL PROJECT

PIXLEY IRRIGATION DISTRICT
TULARE COUNTY
STRUCTURAL DETAILS
ROAD 92 DROP STRUCTURE
DIMENSIONS

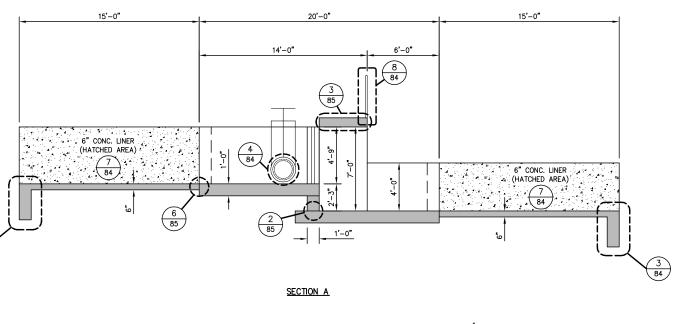
DESIGN ENGINEER: MATT KLINCHUCH LICENSE NO: 83357

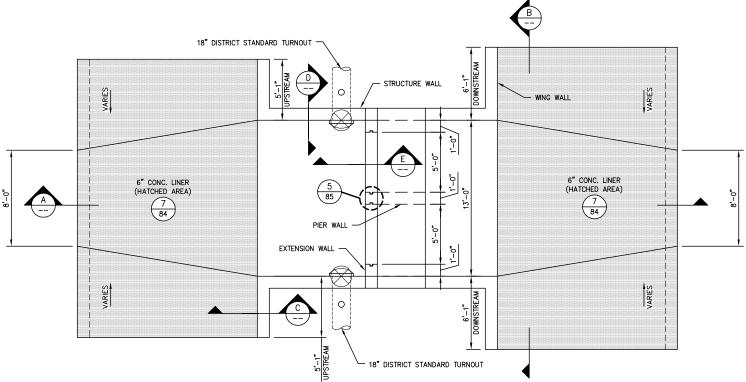
DRAFTED BY: CHECKED BY:
CBC MTK DATE: 01/26/2022 JOB NO: 315920002

ROJECT NO: 315920002 PHASE: DES

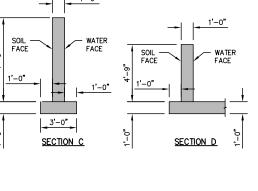
SHEET 82 **82** OF **86**

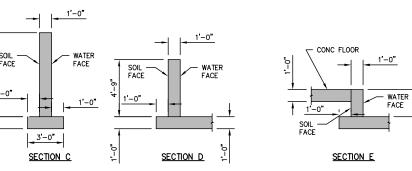
ROAD 92 DROP STRUCTURE DIMENSIONS

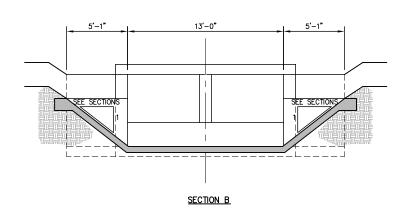




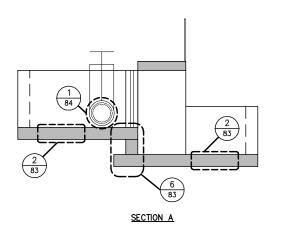


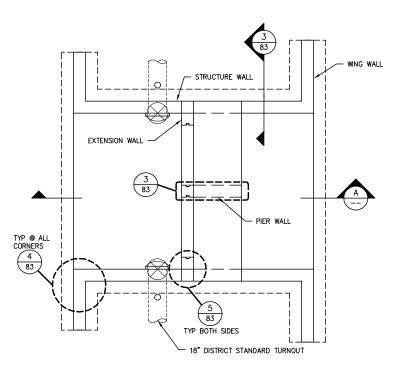












PLAN VIEW

